

Forest Heath District Council

Local Plan Policies Map Book

Submission Regulation 19 stage consultation 10 January 2017 - 21 February 2017



Policies and Inset Maps Key

	Forest Heath district boundary	Local nature reserves (CS2, DM10, DM11, DM12)
	Settlement boundary (CS10) (SA1)	County wildlife sites (CS2, DM10, DM11, DM12)
	Residential (SA2(a-b), SA5(a-b), SA6(a, c-f), SA7(b), SA8 (a, b, d), SA9(a-d), SA11(a-d), SA12(a), SA13(a), SA14(a))	Special protection areas (CS2, DM10, DM11, DM12)
	Employment allocations (SA17(a-b))	RIGs (CS2, DM10)
22223	Mixed use (SA4(a), SA6(b), SA7(a), SA10(a), SA13)	SSSI (CS2, DM10, DM11, DM12)
	Retail (SA18)	400m Woodlark/Nightjar constraint zone (CS2, DM10, DM11, DM12)
	Cemetery (SA3)	1500m Stone Curlew constraint zone (CS2, DM10, DM11, DM12)
	School expansion site (SA14, SA15)	1500m Stone Curlew nesting constraint zone (CS2, DM10, DM11, DM12)
	Existing employment areas (SA16(a-n)	Special areas of conservation (CS2, DM10, DM11, DM12)
22222	Buffer (SA7, SA8, SA9(a), SA9(d), SA10)	Countryside (CS2, DM10, DM11, DM12)
M	Yellow Brick Road, Newmarket (SA6(d), SA16(m), CS2)	Outside plan area
	Primary shopping area (DM35)	
	Town centre masterplan boundary (SA19)	Document References
		Site Allocation Local Plan Submission Draft (January 2017) = SA1 - SA19
F., 3	Town centre boundary (DM35)	Forest Heath & St Edmundsbury Joint Development Management

Conservation areas (DM17)

Scheduled monuments (DM20)

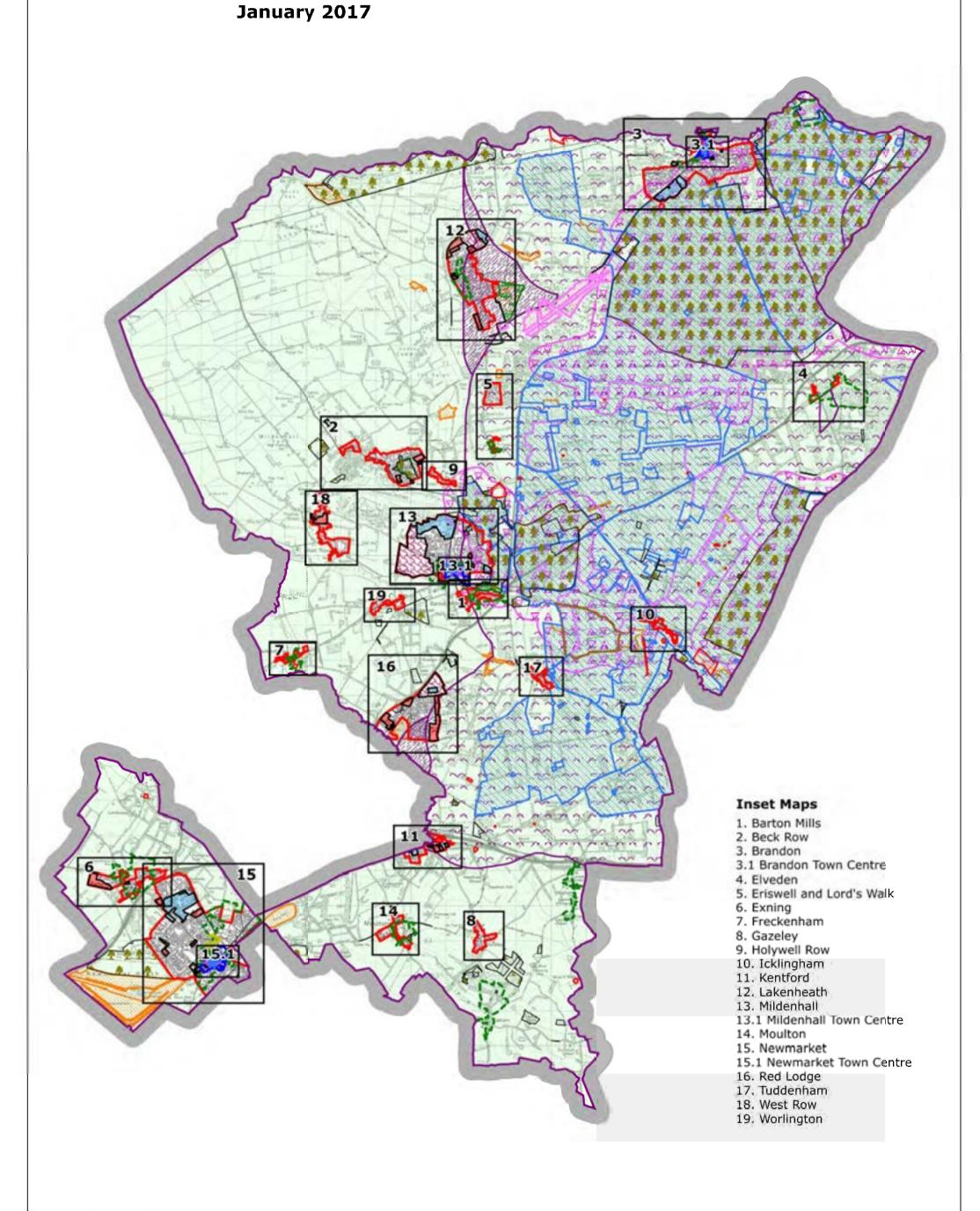
Roadside Nature Reserves (CS2)

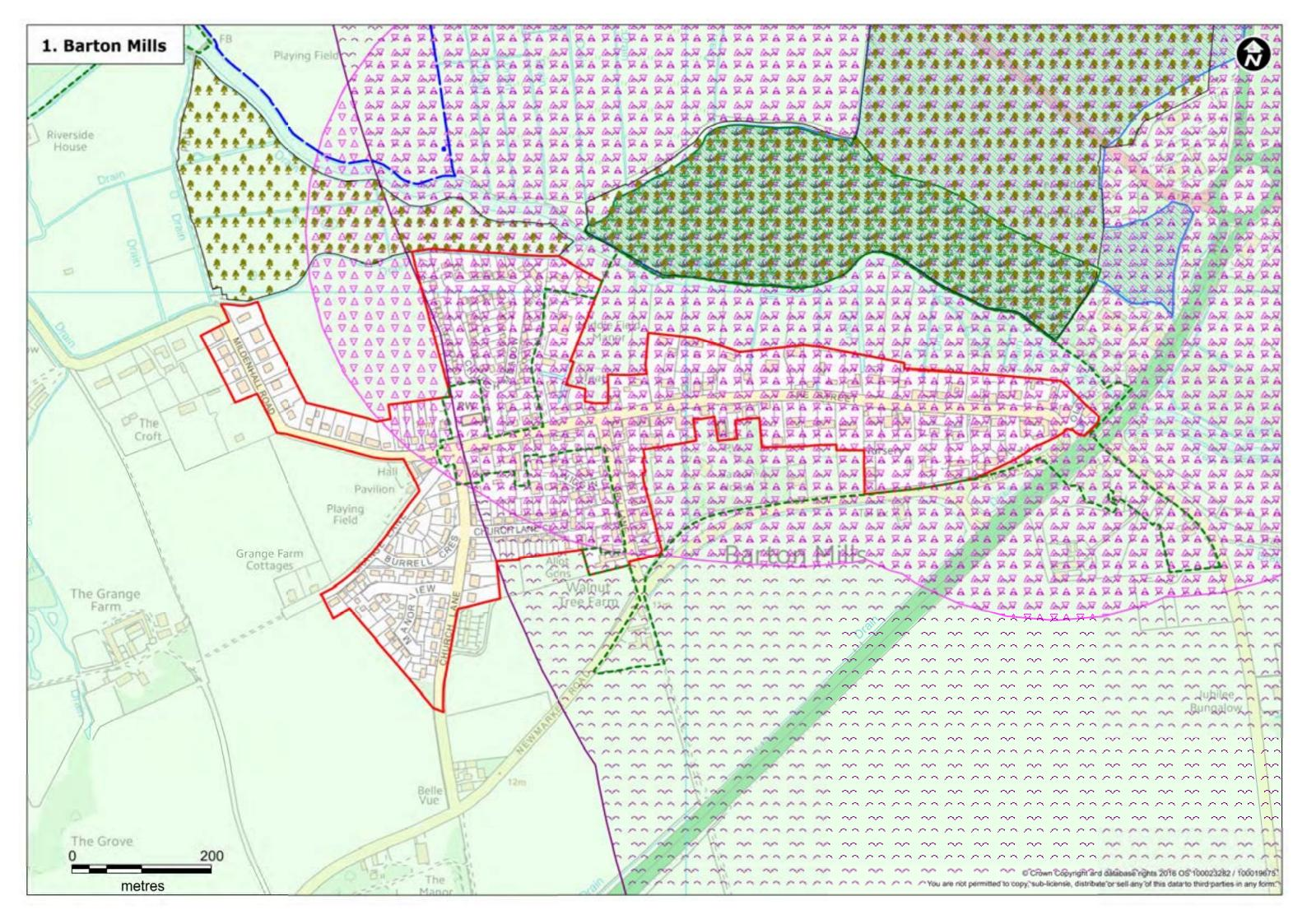
Forest Heath & St Edmundsbury Joint Development Management Policies Document (February 2015) = DM

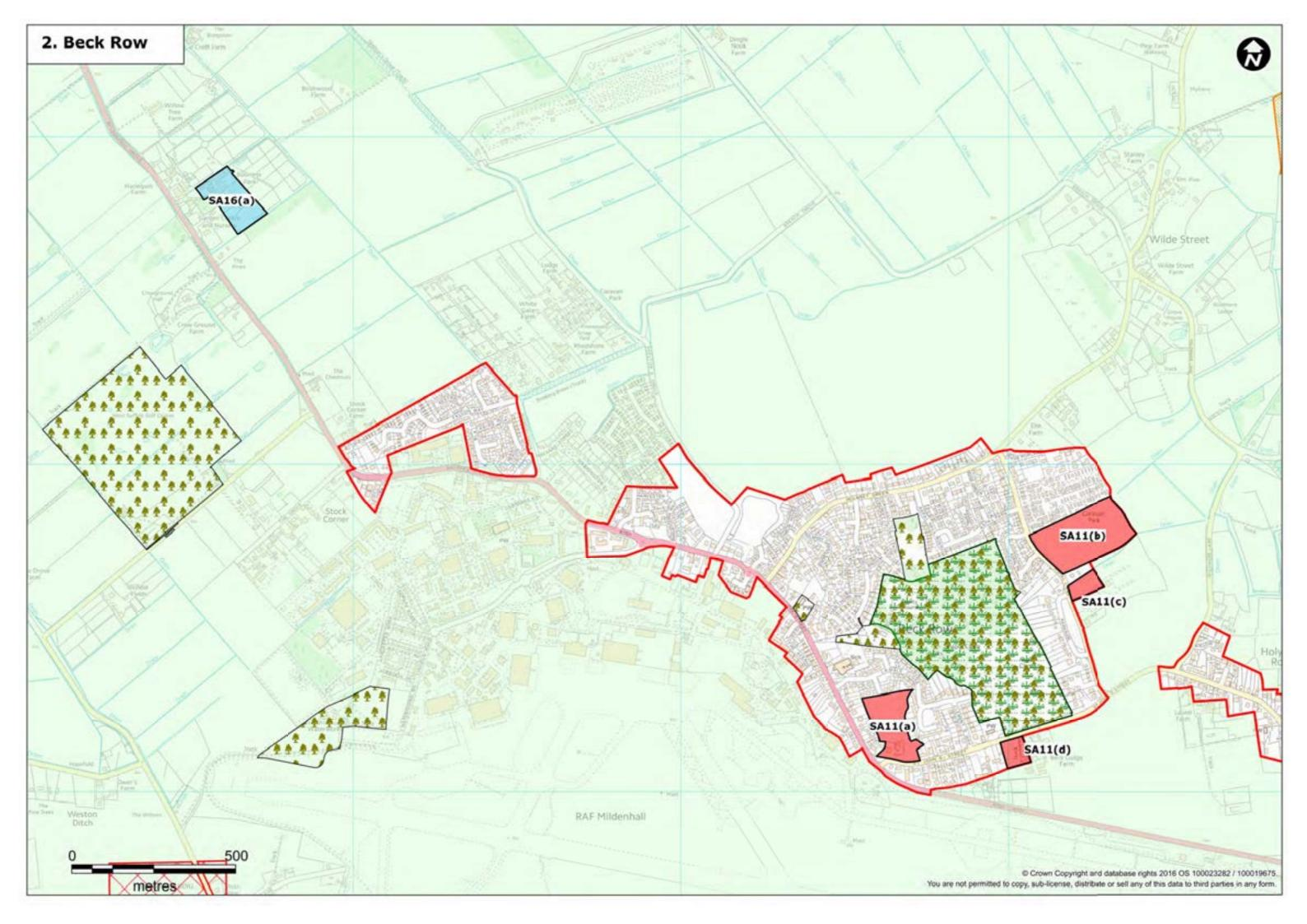
Forest Heath Core Strategy Development Plan Document (May 2010) = CS

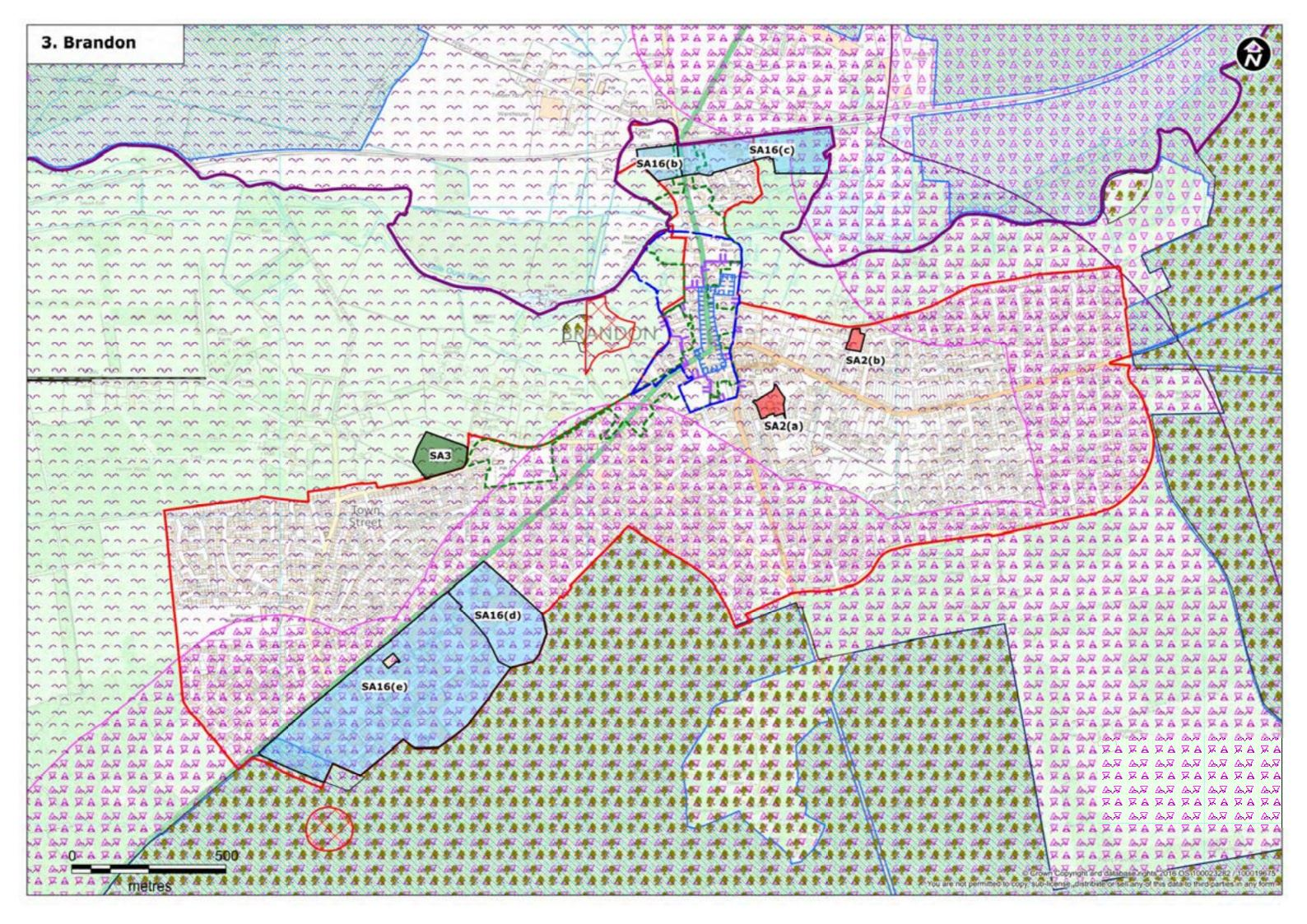
Forest Heath District Council Local Plan Submission Draft Policies Map

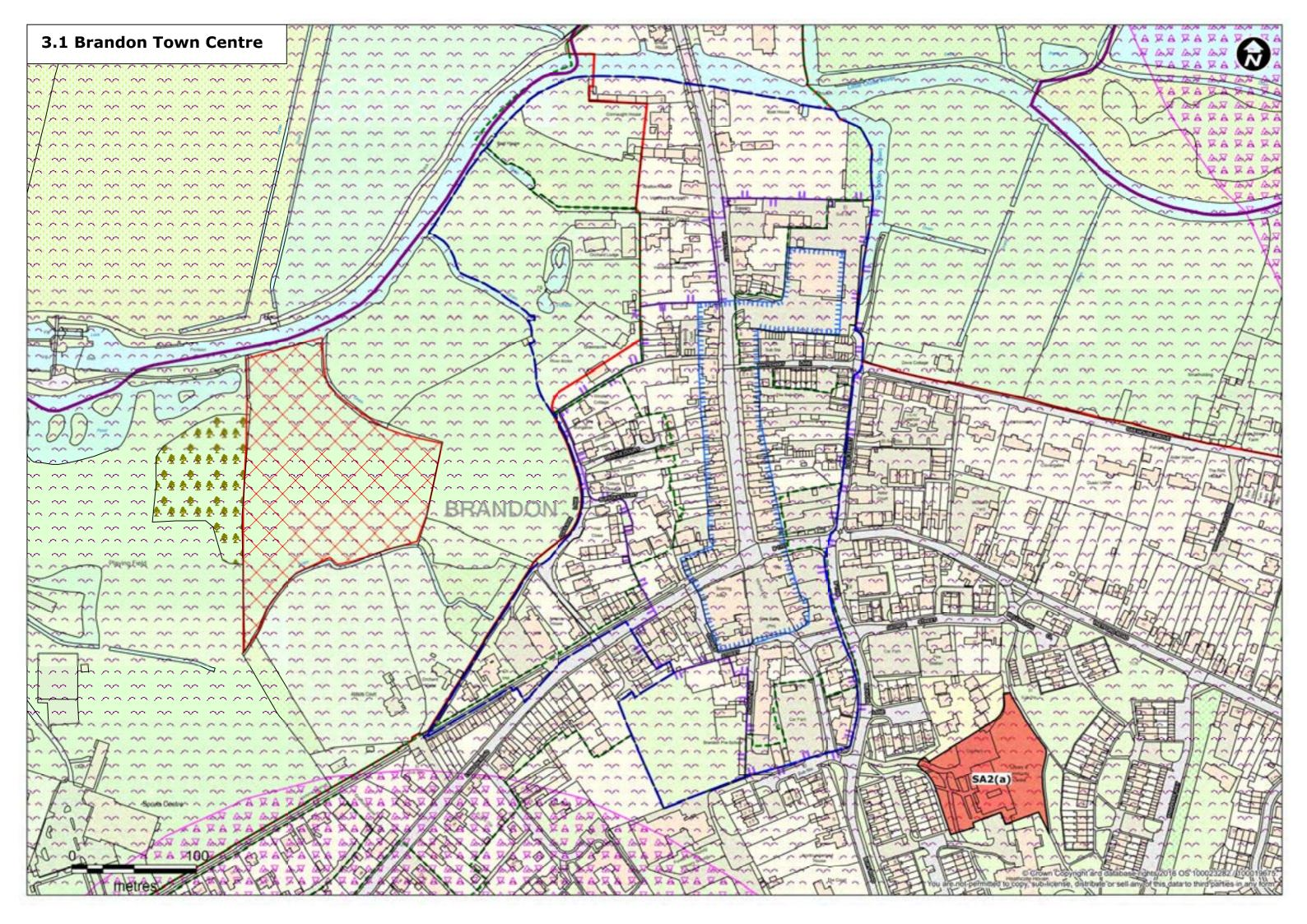


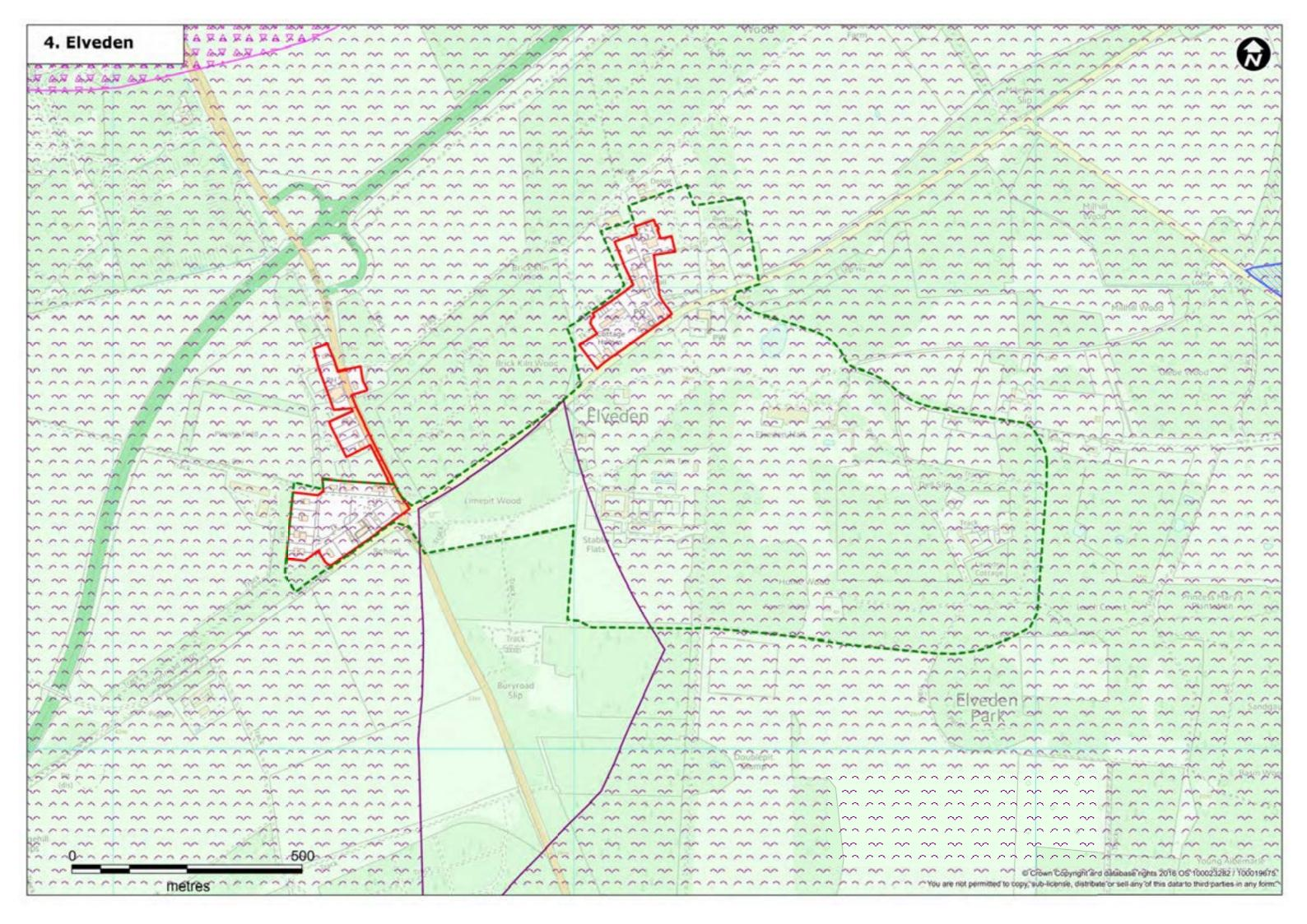


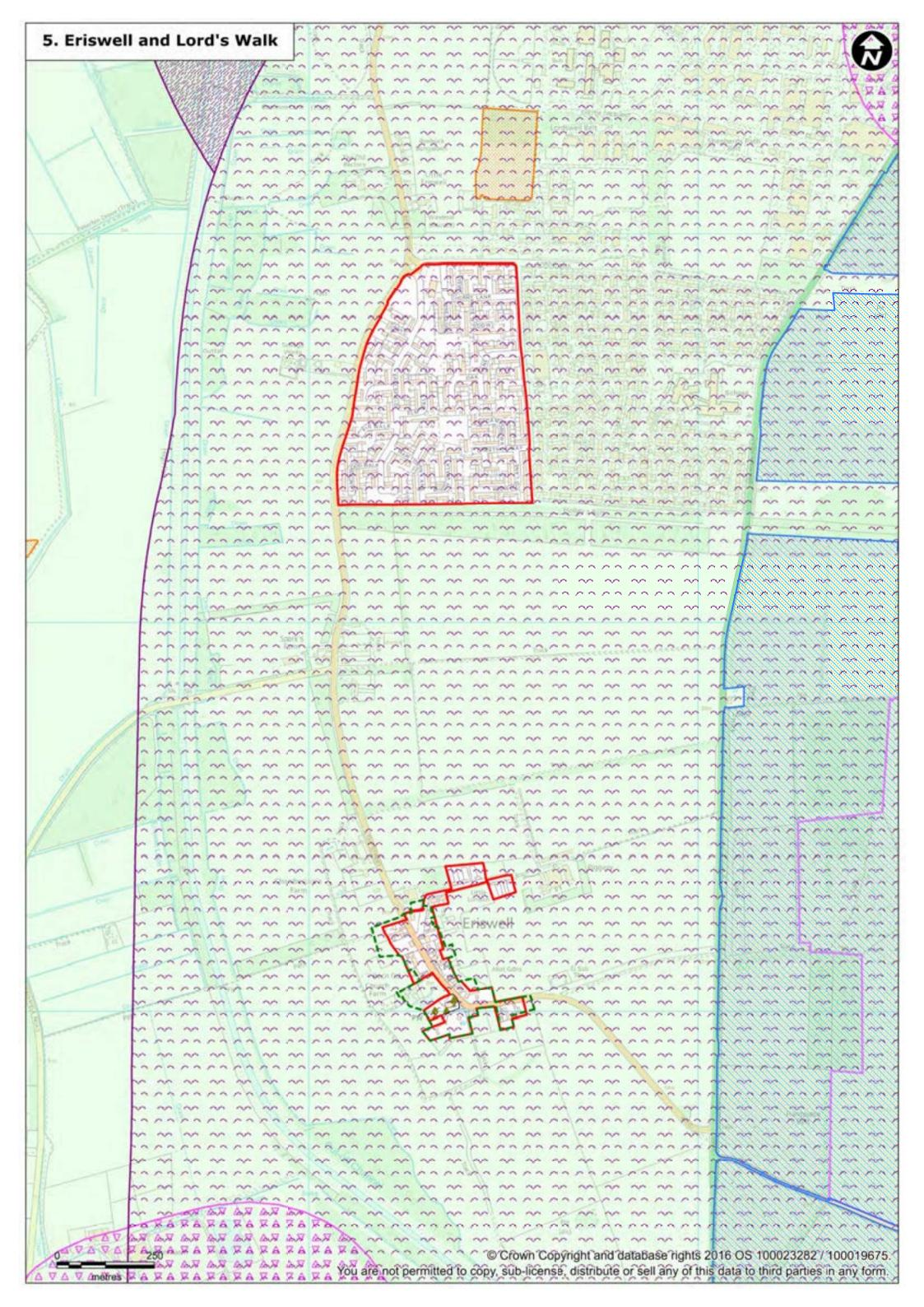


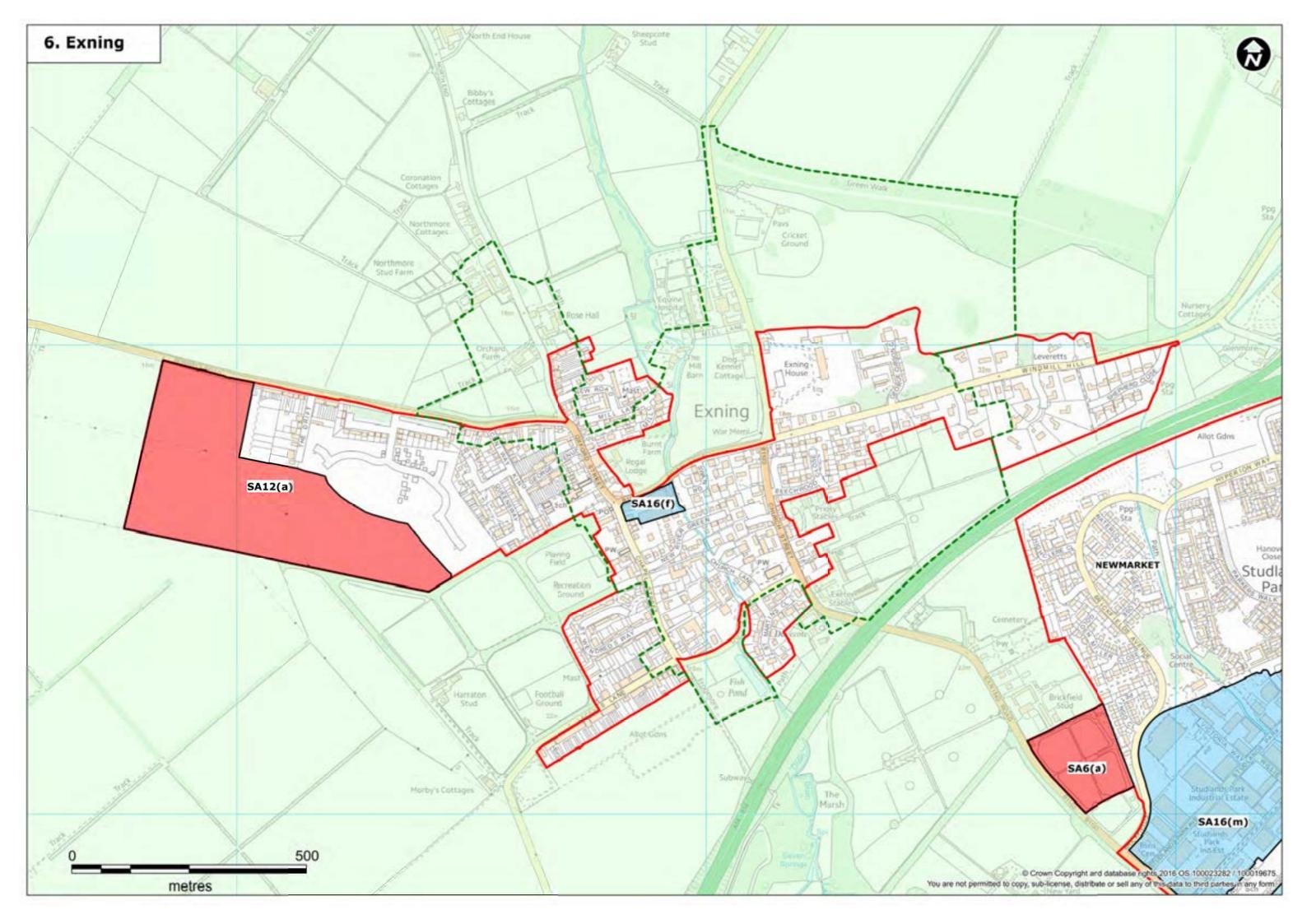


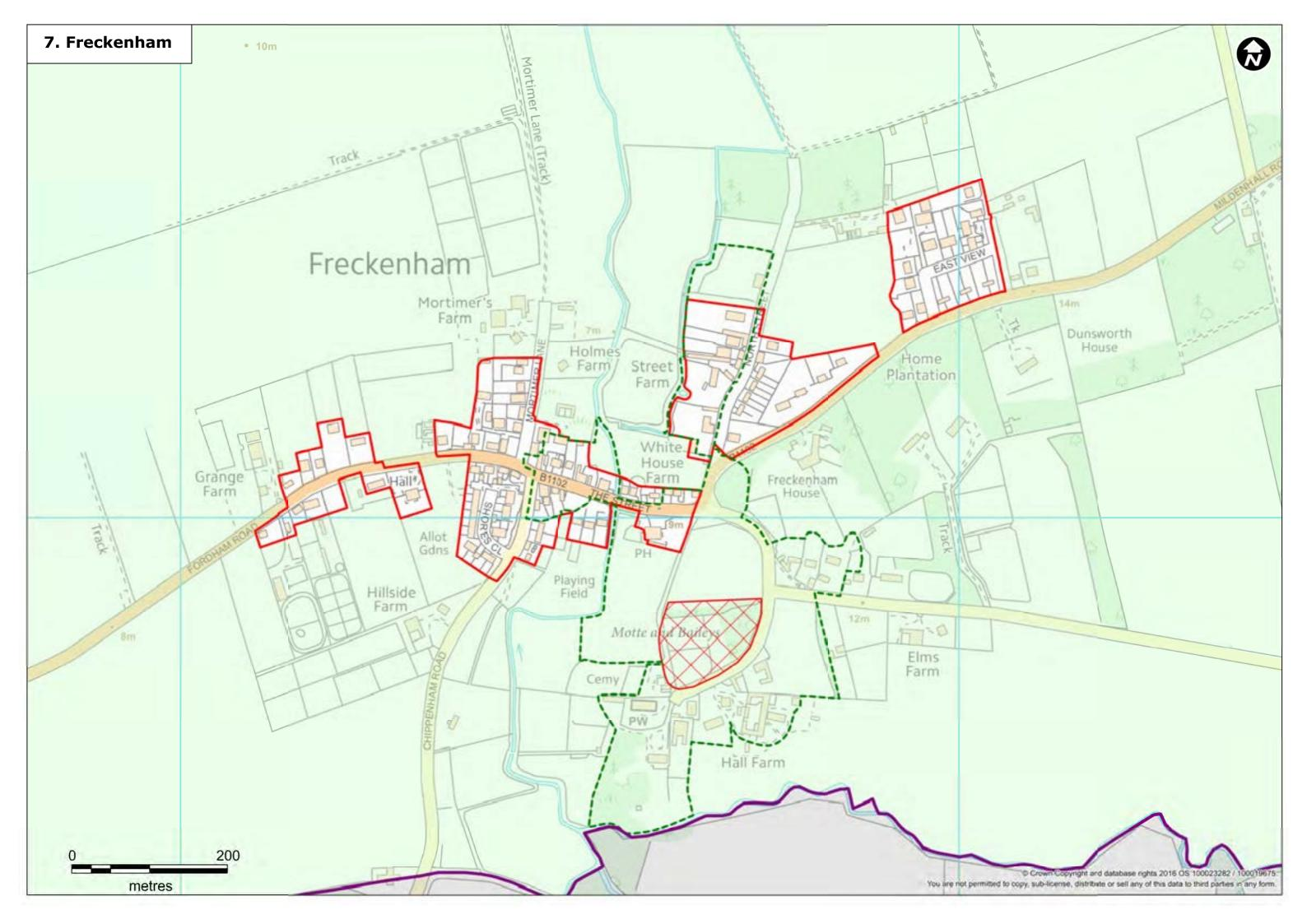


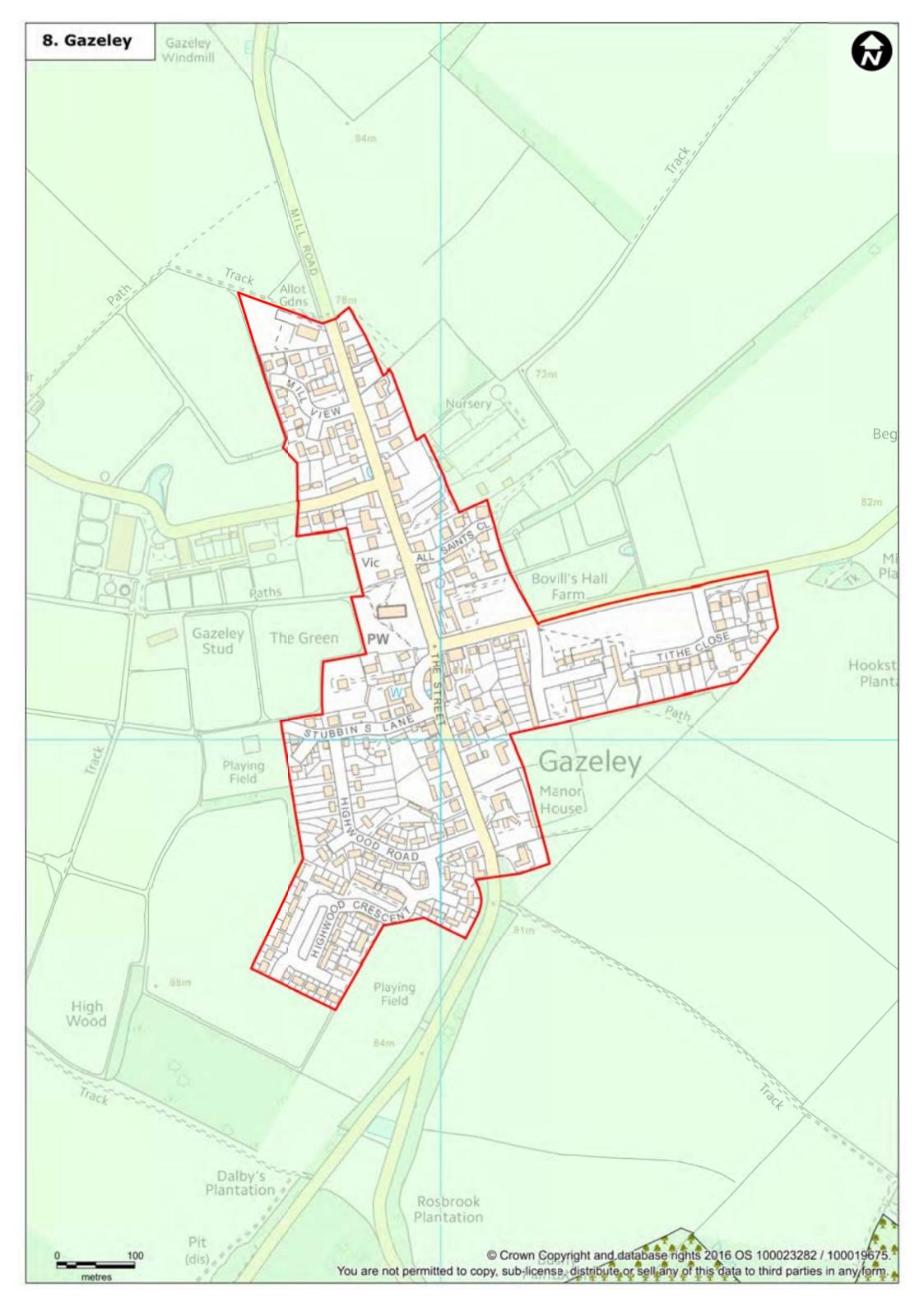


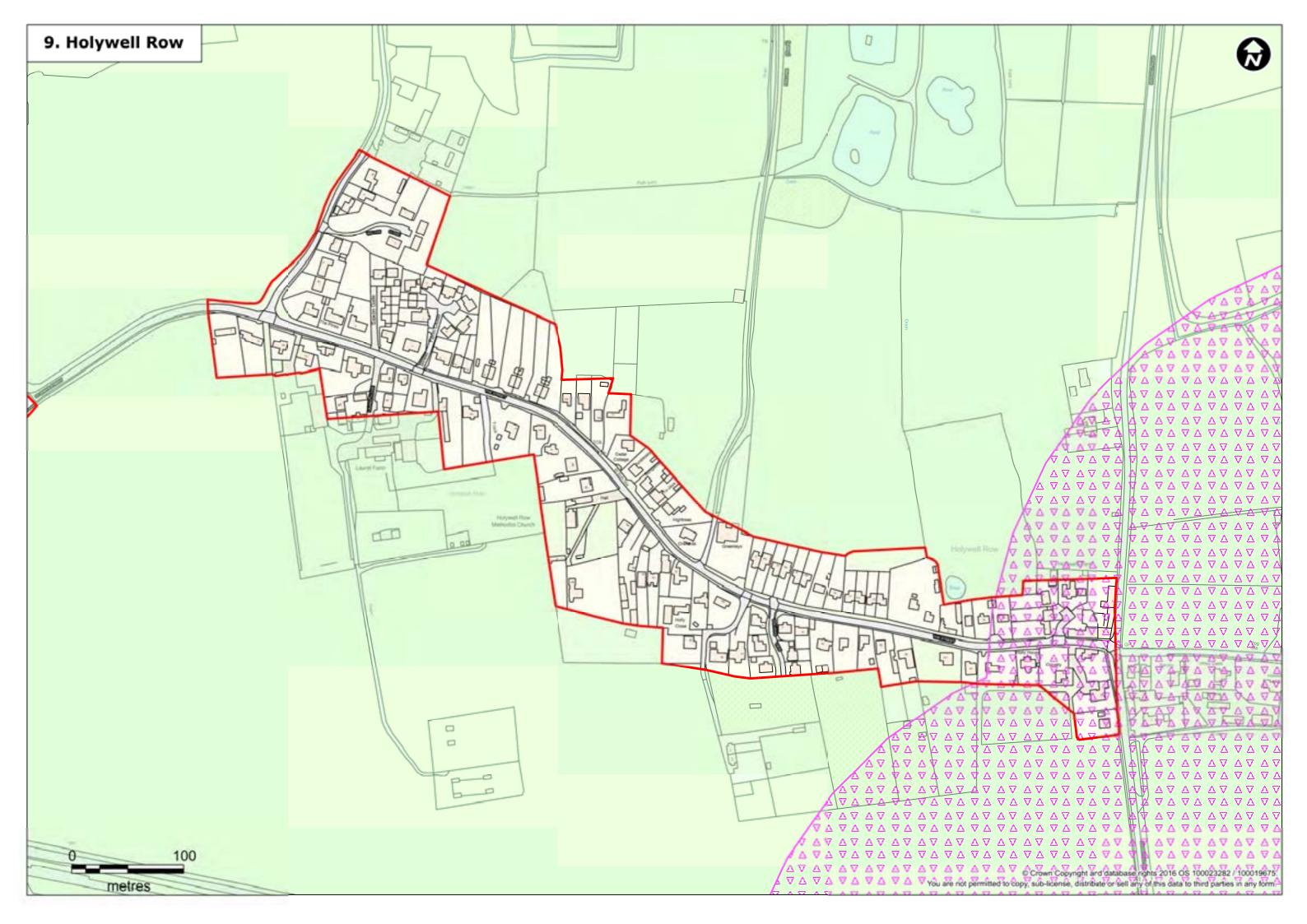


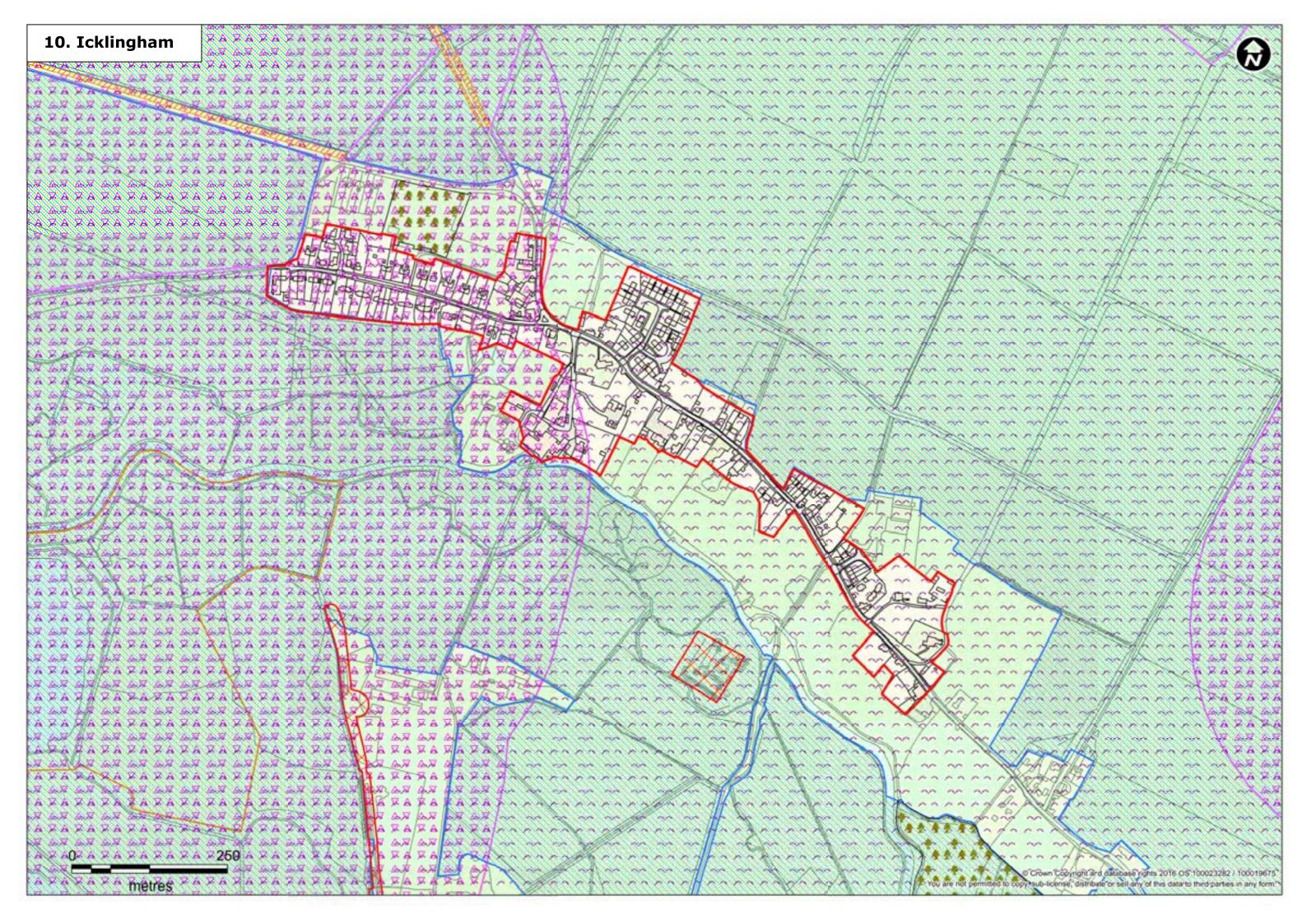


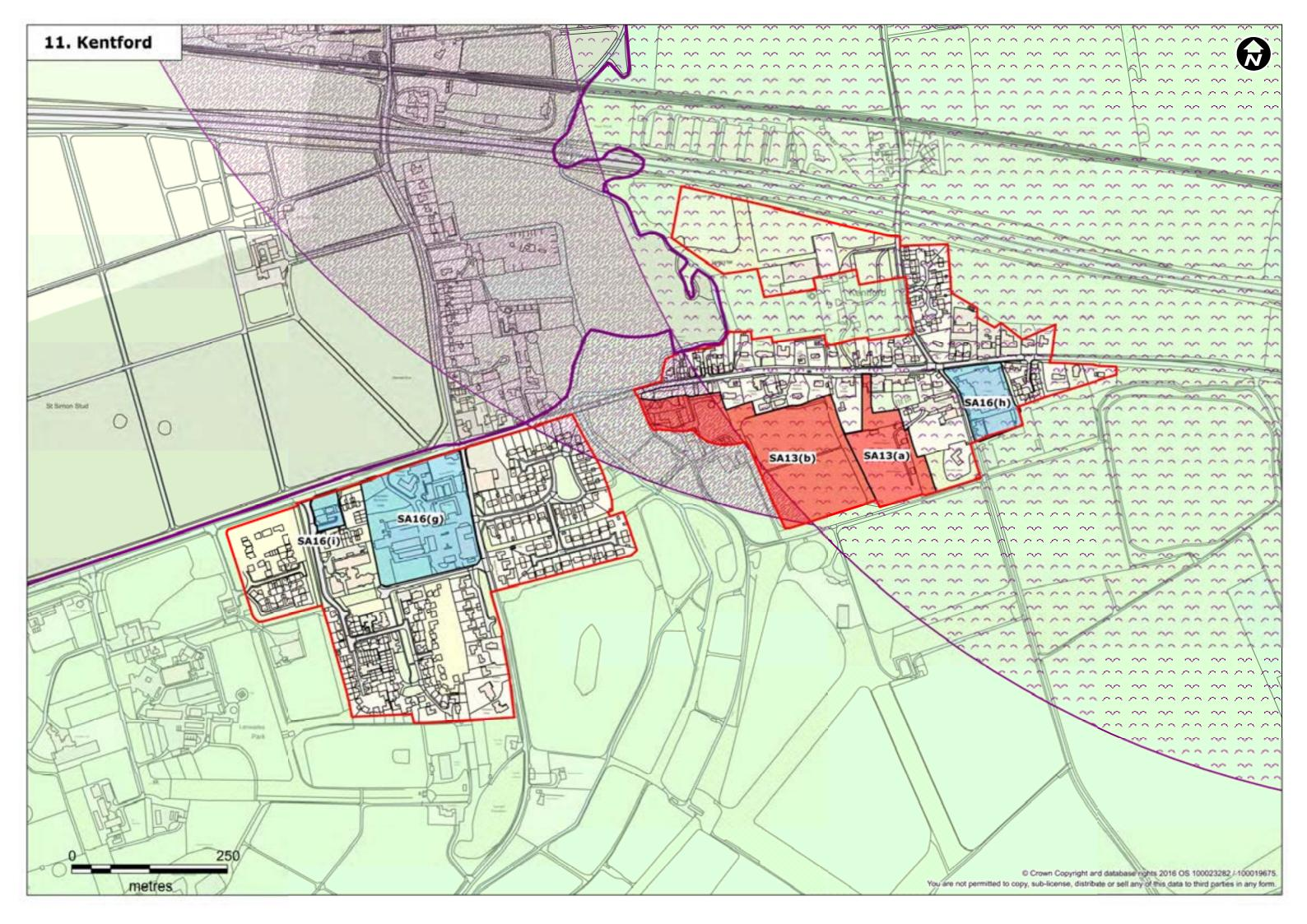


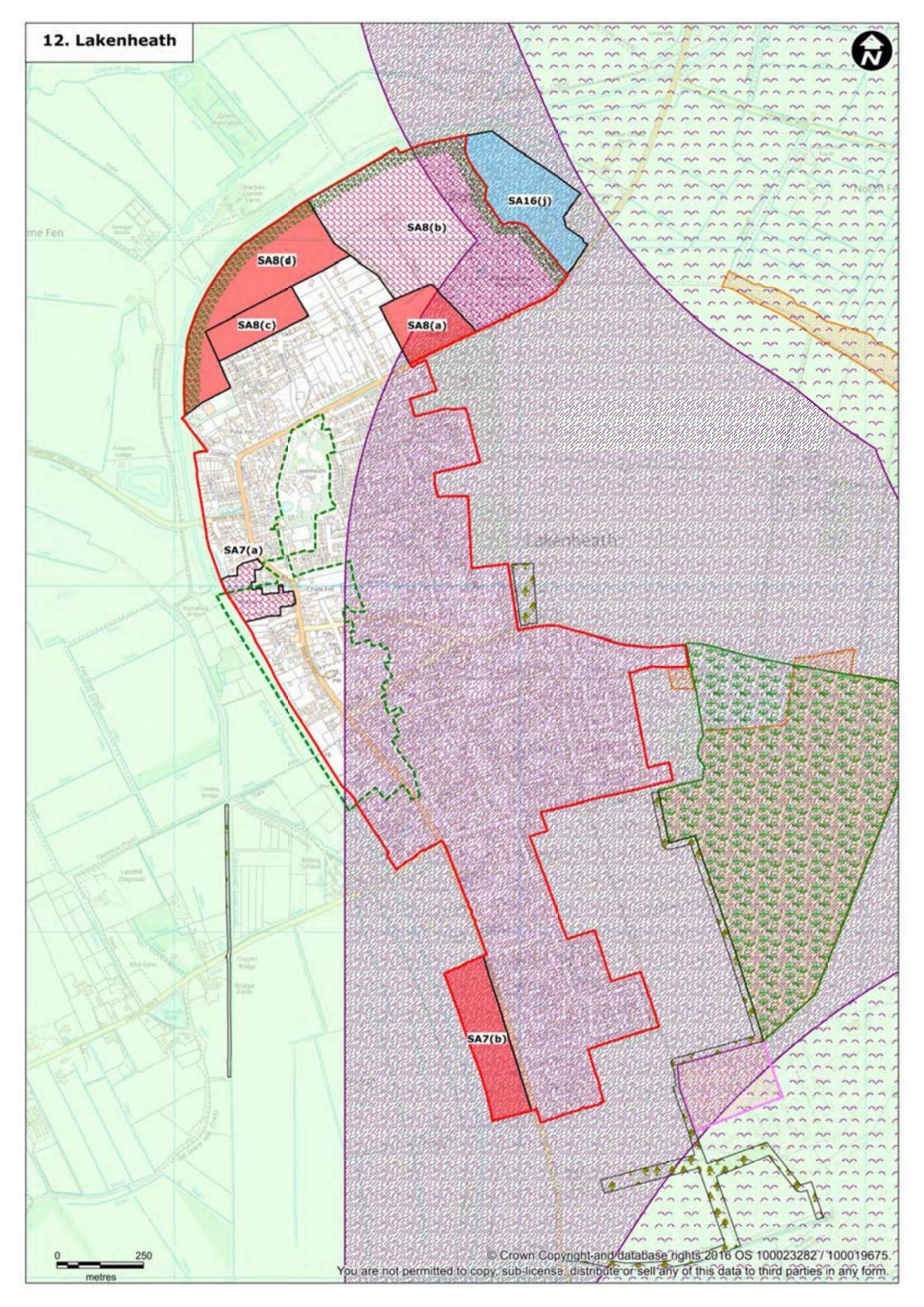


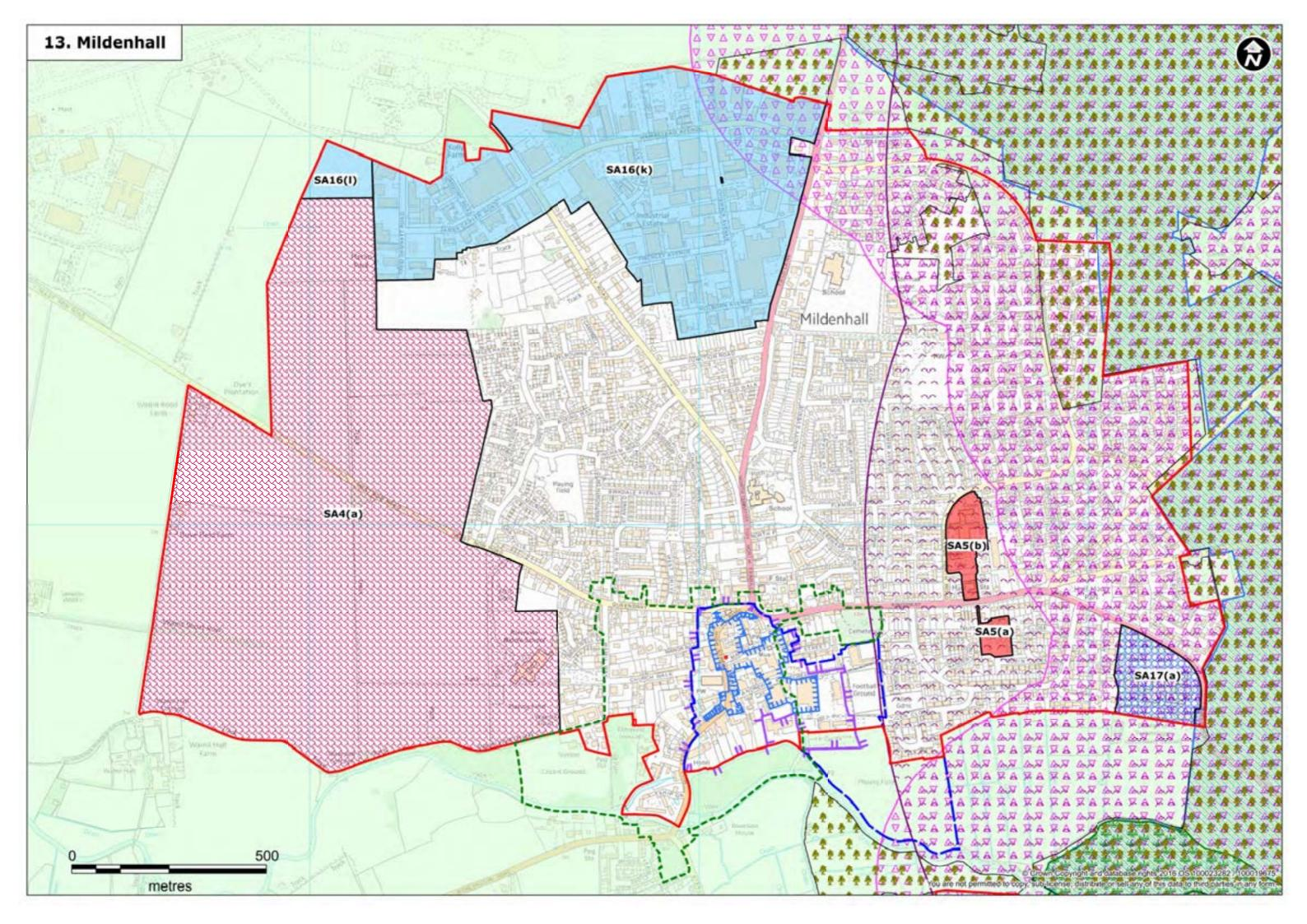


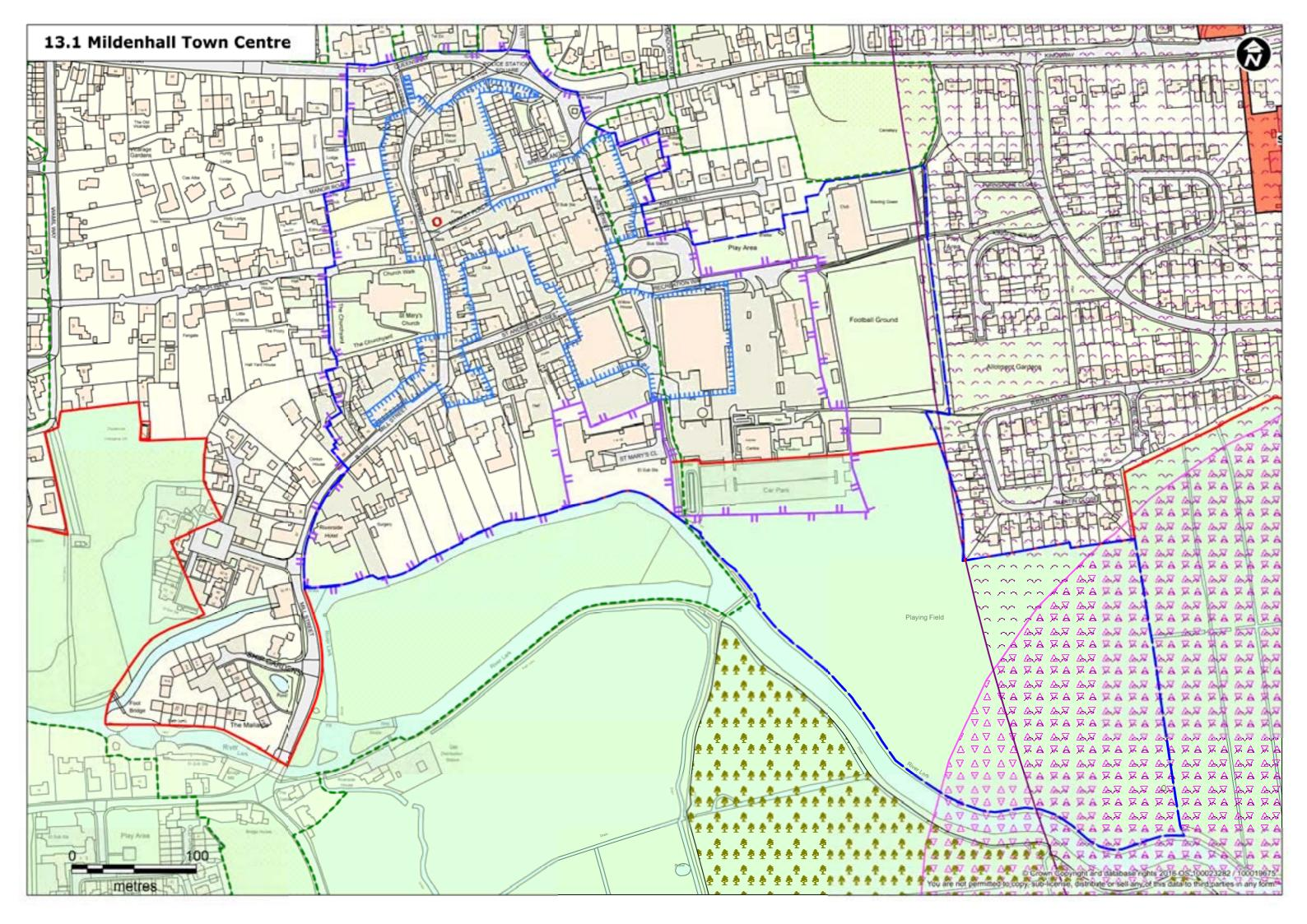


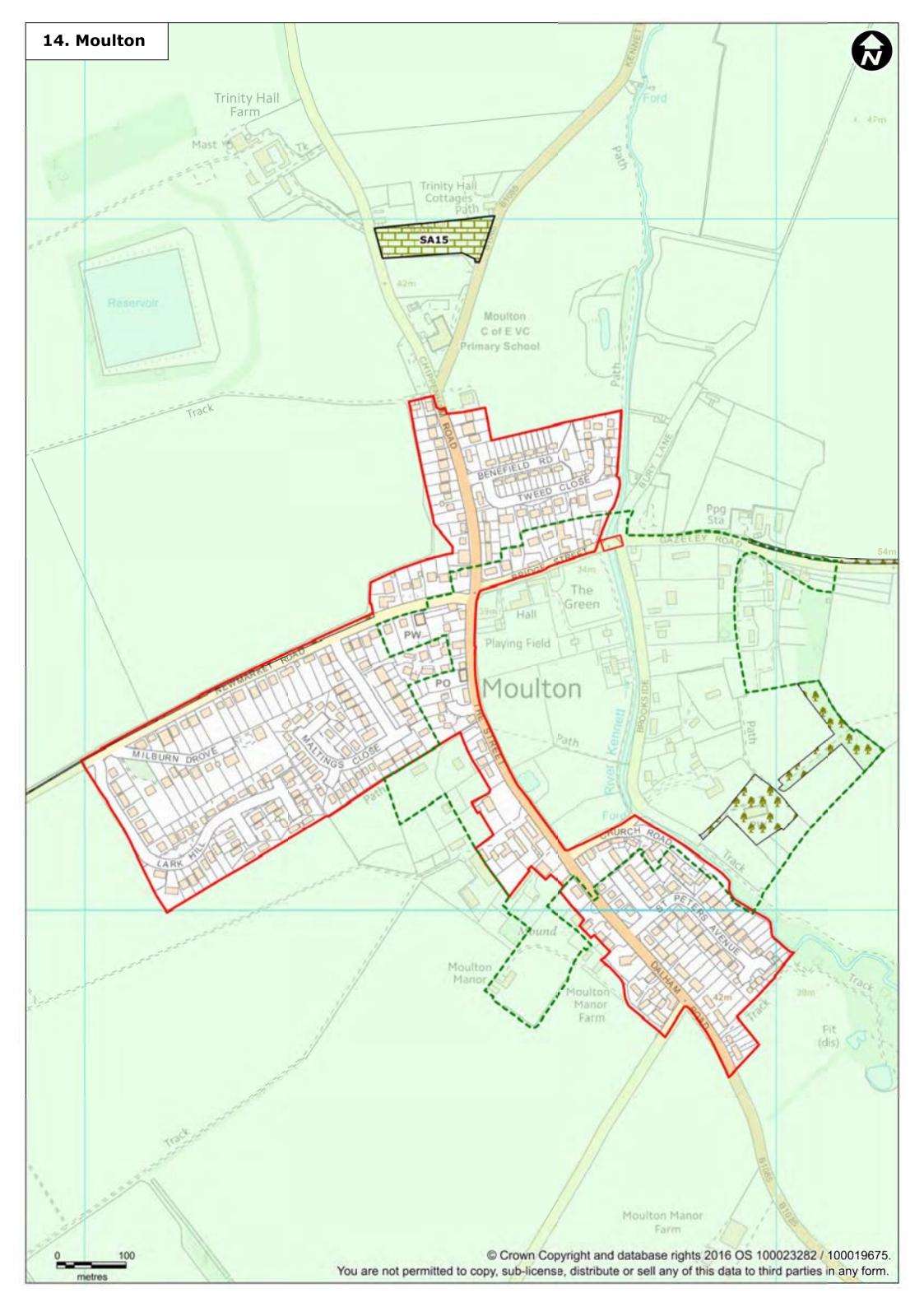


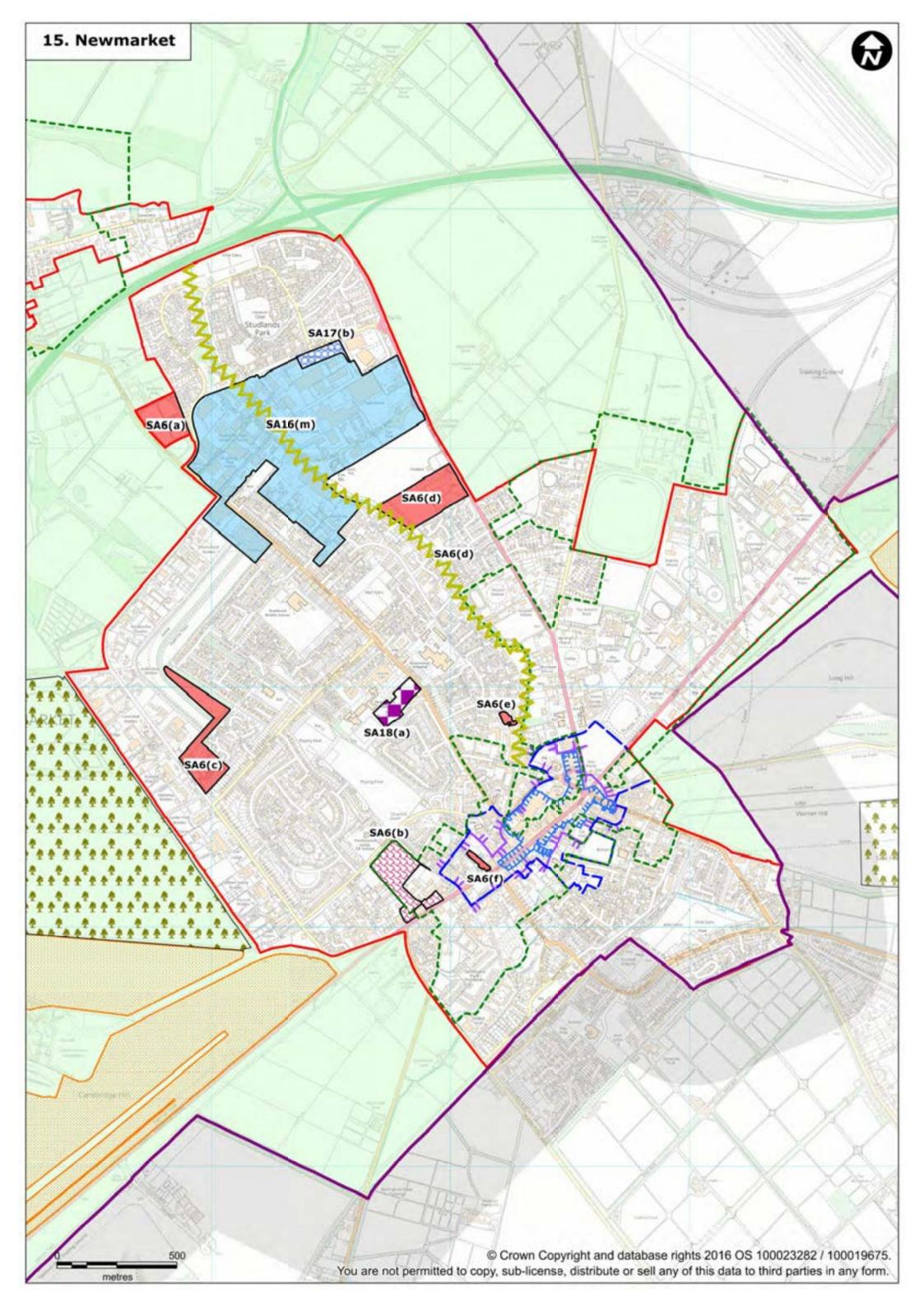


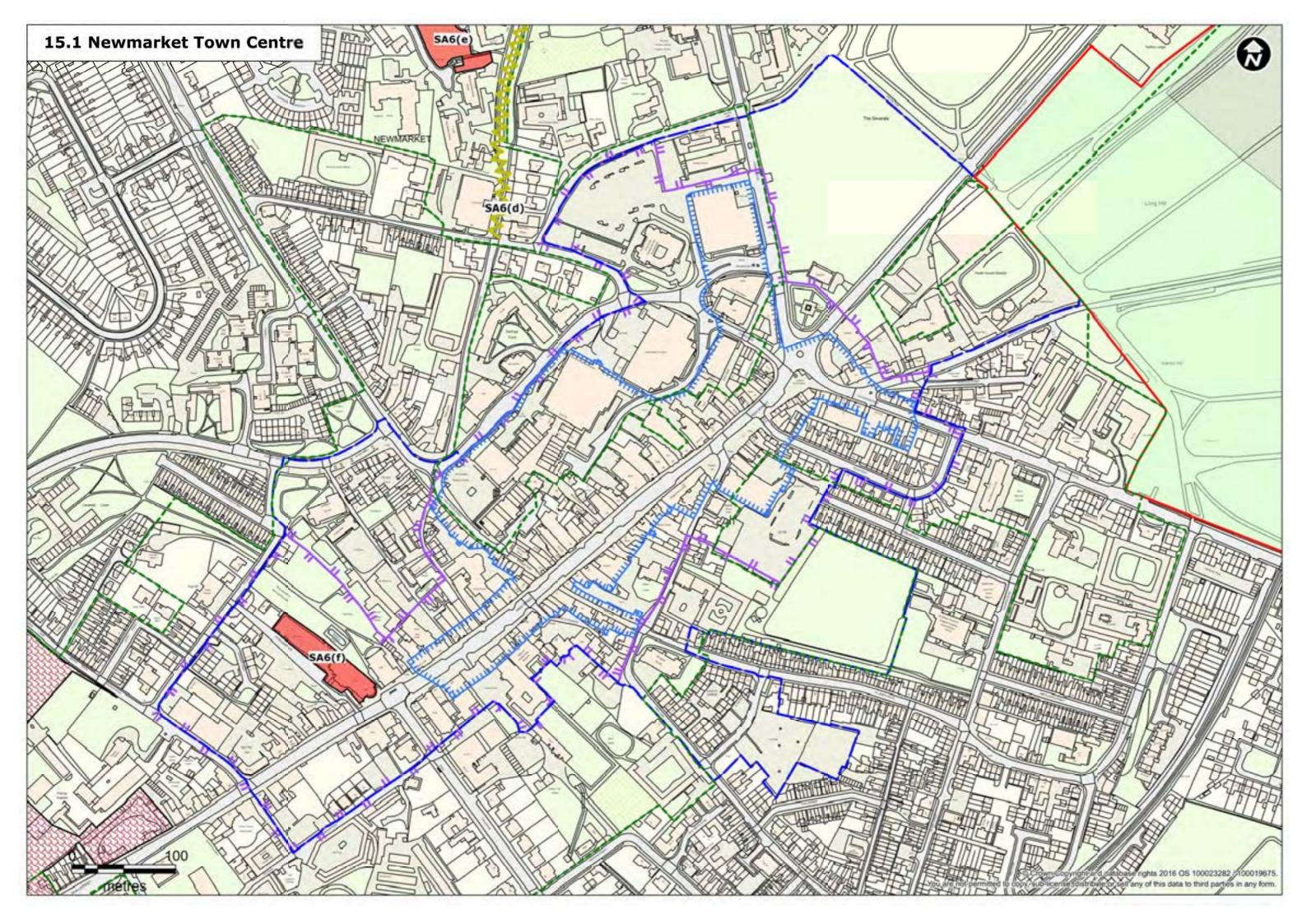


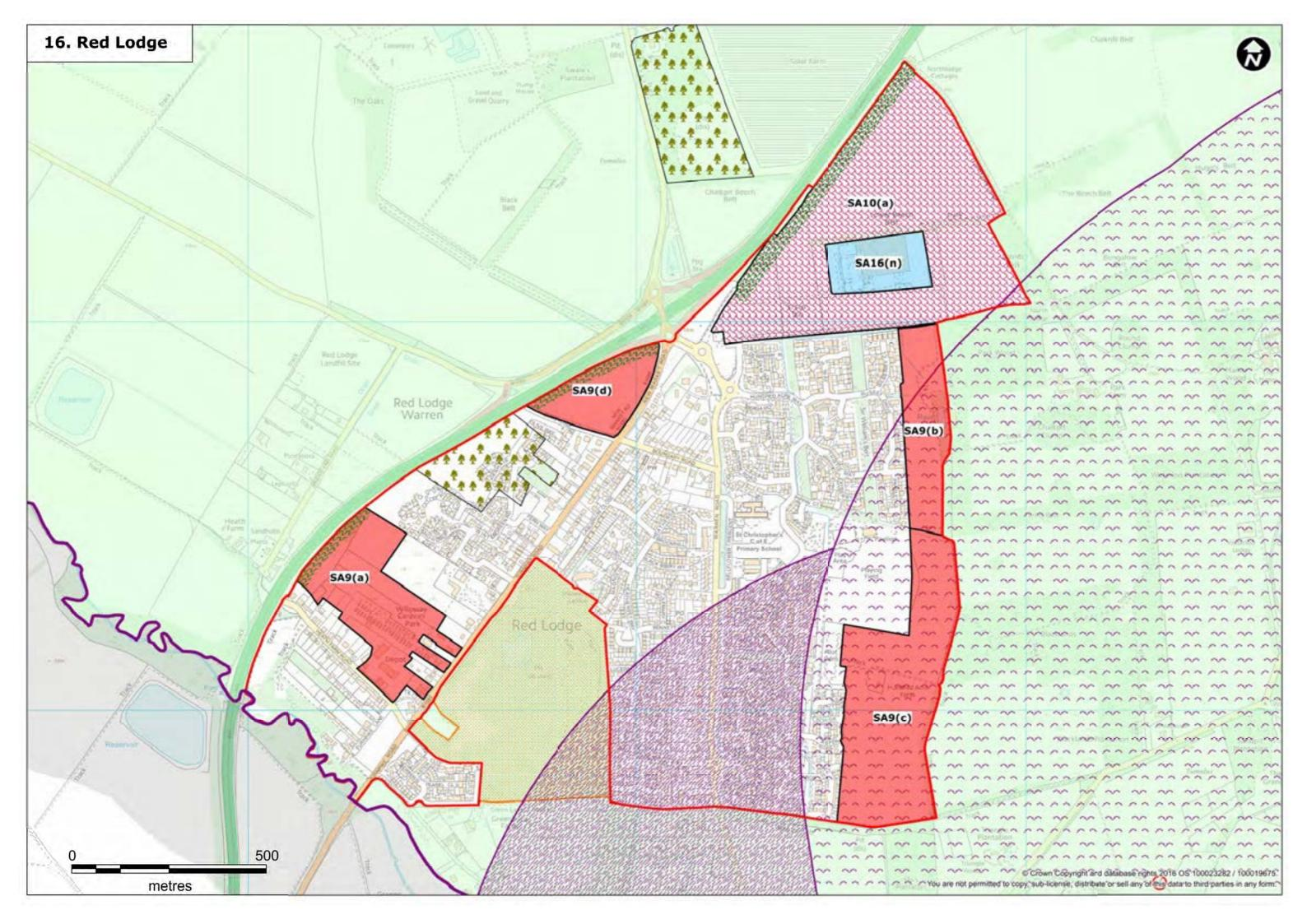


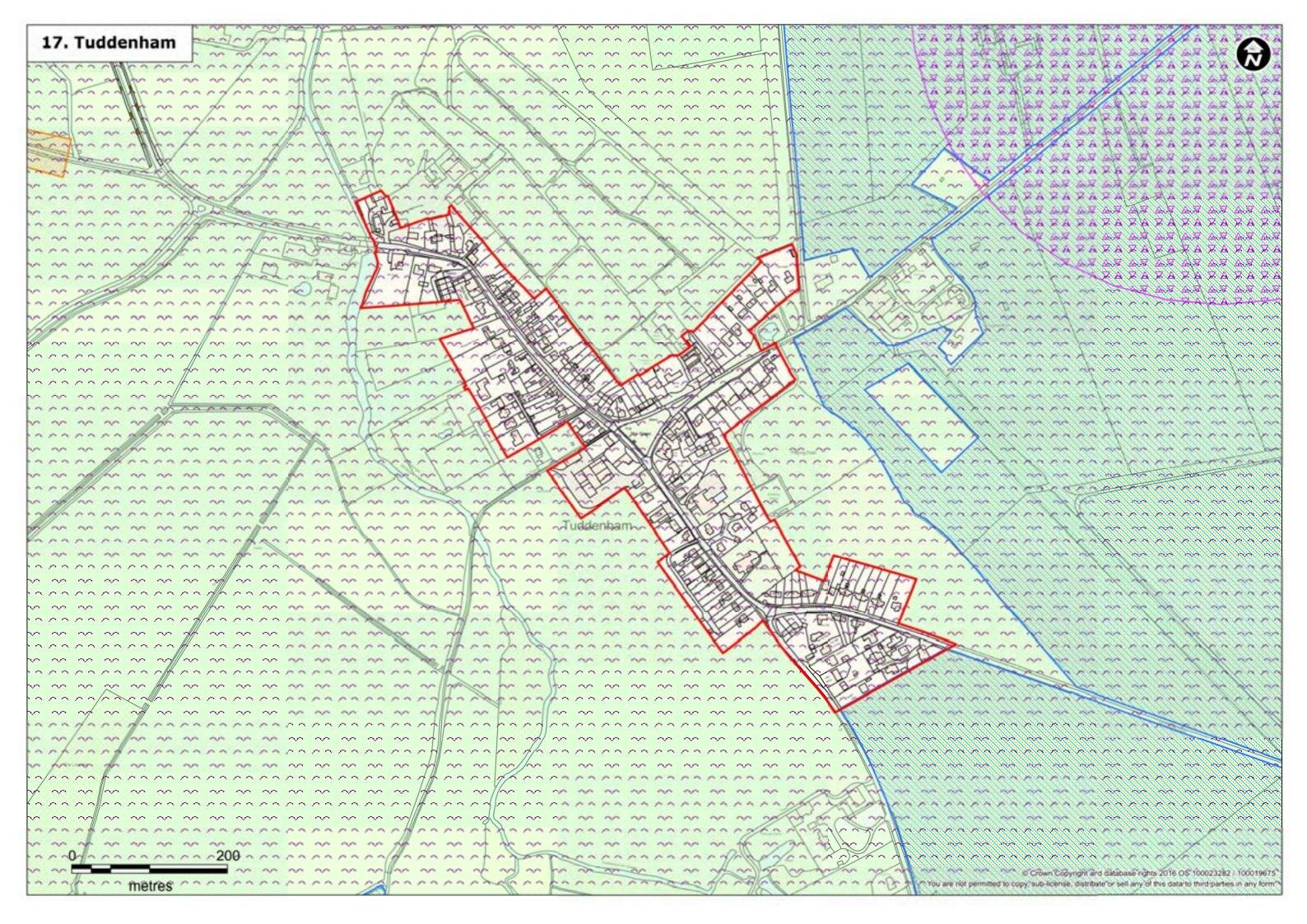


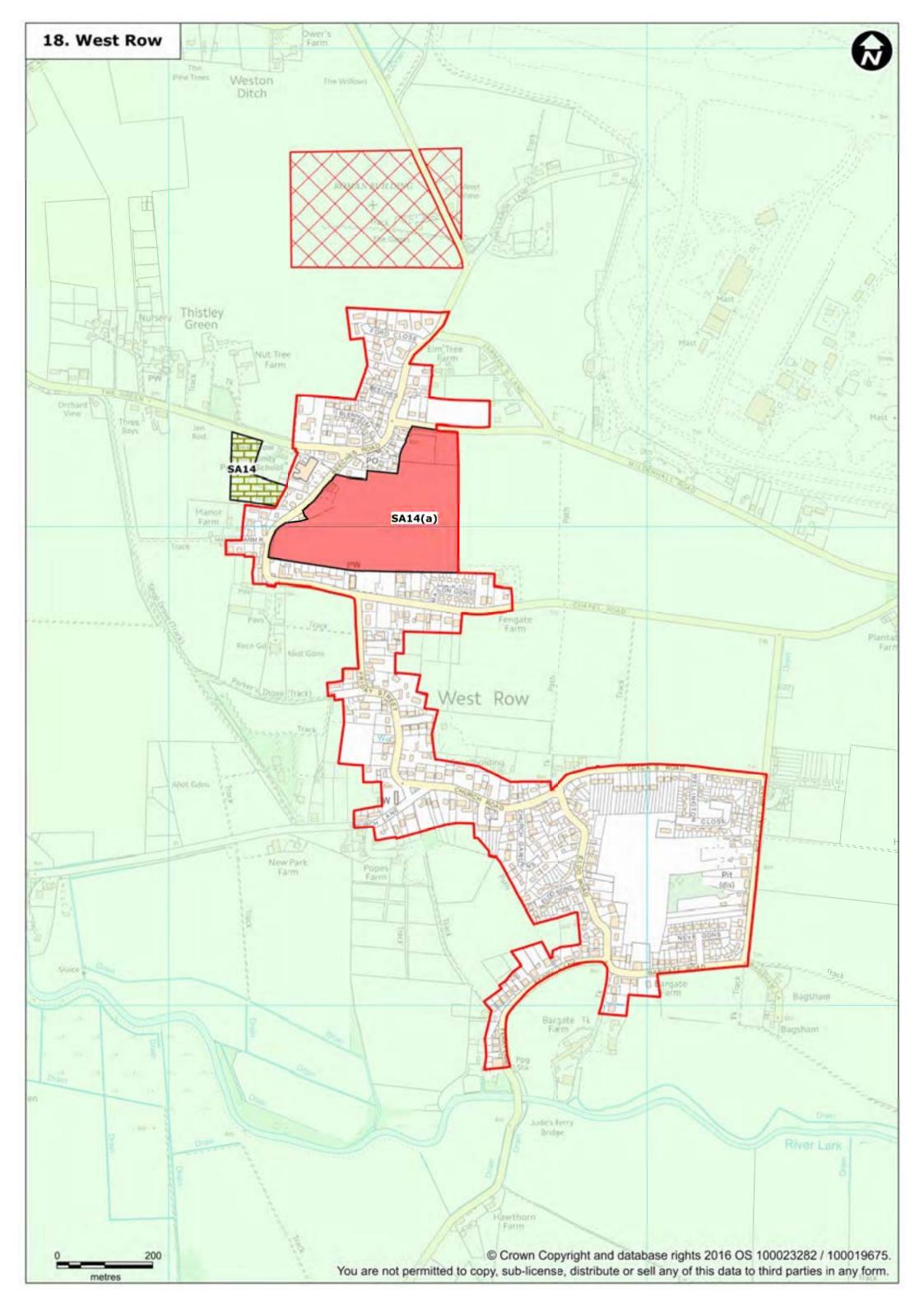


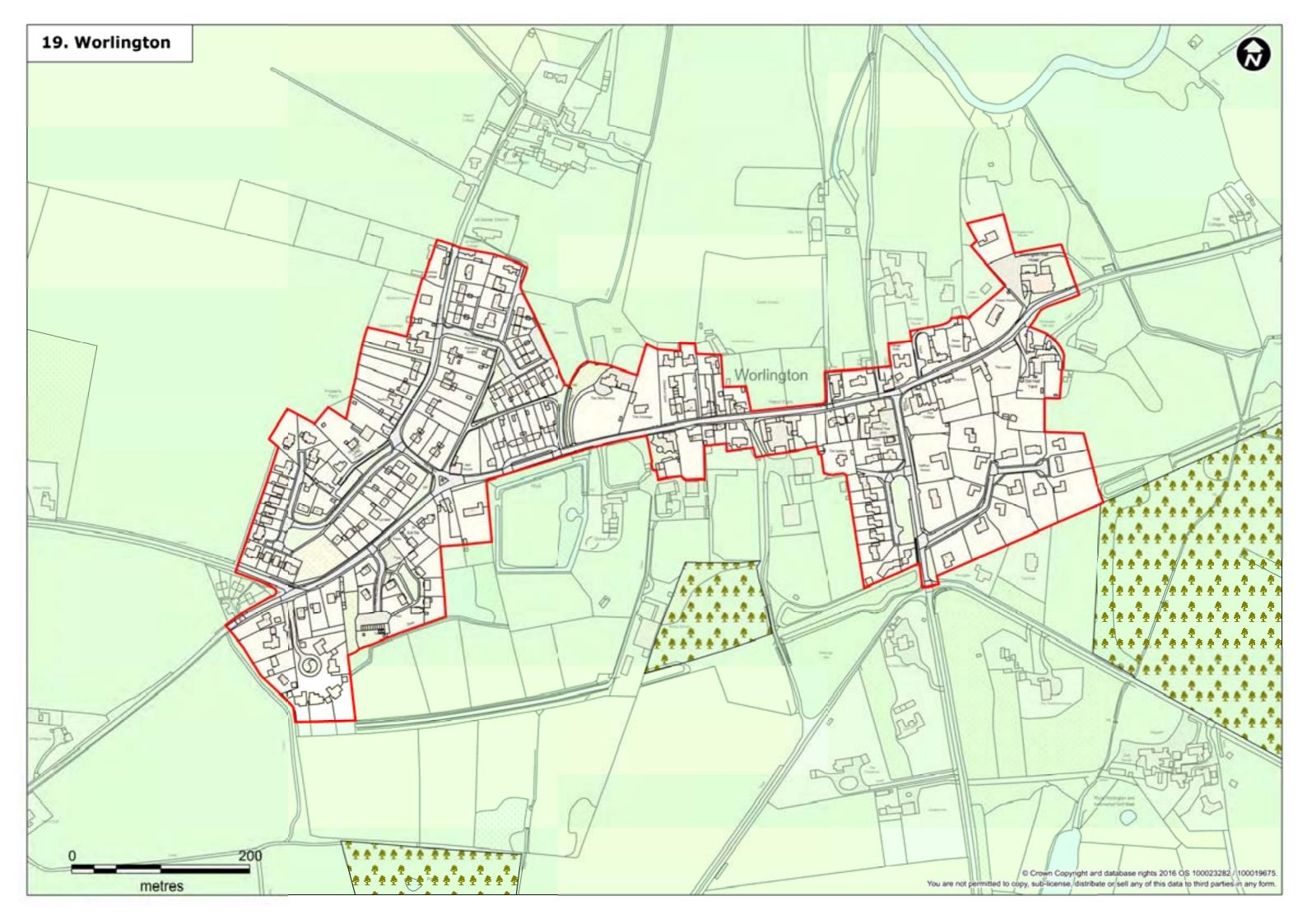














Forest Heath

District Council

Tel: 01284 757368

Email:planning.policy@westsuffolk.gov.uk www.westsuffolk.gov.uk/fhlocalplan