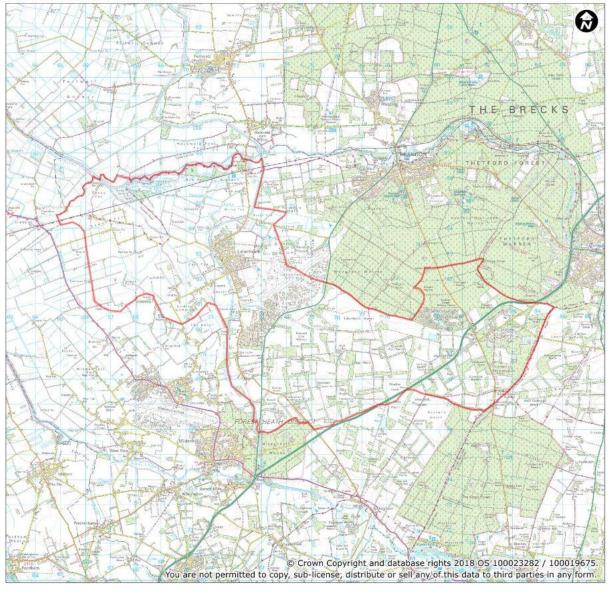


Ward report: Lakenheath ward

This report provides a snapshot of Lakenheath ward, using data that are available at Census Output Area or in some cases Lower Layer Super Output Area (LSOA) level. The number of datasets available at these levels is more limited than at higher levels e.g. district. This means that some datasets are only available in census years at this level and not for more recent years. Please note that due to the methodology used for rounding numbers, values will not always round to 100% when displayed to 1 decimal place.

For further statistical information, please contact the Policy Team on 01284 757634

Lakenheath Ward



People

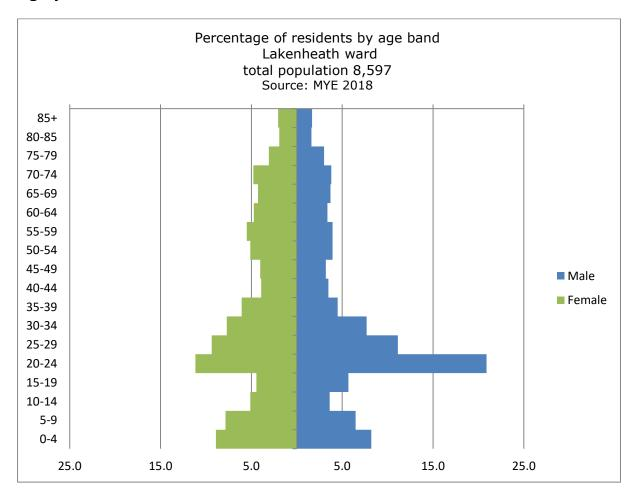
Population:

Lakenheath ward has a resident population of 8,597 persons. (Source: ONS Mid-Year Estimates (MYE) 2018)

Residential dwellings:

The number of residential dwellings in Lakenheath ward is 3,471. (Source: West Suffolk Local Land and Property Gazetteer. March 2019)

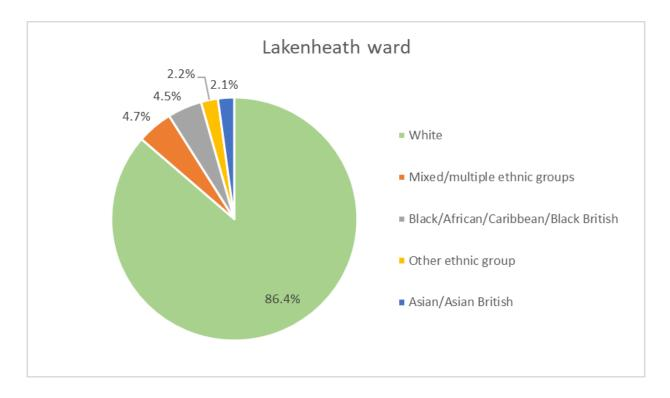
Age profile:



% of resident population	Lakenheath ward	West Suffolk	England
under 16	20.6%	19.1%	19.2%
16-64	64.6%	59.9%	62.6%
65 and over	14.9%	20.9%	18.2%

Ethnic profile:

The ethnic profile of Lakenheath ward is shown below. (Source: Census 2011)



	Lakenheath		
Residents by ethnicity (%)	ward	West Suffolk	England
White	86.4%	94.6%	85.4%
Mixed/multiple ethnic groups	4.7%	1.8%	2.3%
Black/African/Caribbean/Black British	4.5%	1.3%	3.5%
Other ethnic group	2.2%	0.5%	1.0%
Asian/Asian British	2.1%	1.8%	7.8%

Religion:

The table below shows the religion stated by residents. (Source: Census 2011)

Religion %	Lakenheath ward	West Suffolk	England
Christian	66.2%	62.9%	59.4%
No religion/Religion not stated	32.6%	35.5%	31.9%
Other faiths	1.2%	1.6%	8.7%

Economy and skills

Businesses: (Source: Mint UK)

Lakenheath ward has a total of 211 businesses registered at Companies House (April 2019). 17 of these companies employ ten or more people. 21 companies have incorporation dates in the last year (April 2018 – April 2019) i.e. are businesses that have recently started up.

Educational attainment: (Source: Suffolk County Council 2017-18)

The percentage of pupils achieving a 'good level of development' in Early Years Foundation Stage and the percentage of pupils achieving at least grade 4 and grade 5 in English and Maths GCSE is shown below:

	Lakenheath ward	West Suffolk	Suffolk	England
Percentage of pupils who achieved a 'good level of development' in Early Years Foundation Stage	68.4%	71.0%	71.5%	71.5%
Percentage of pupils who achieved at least grade 4 in English and Maths GCSE	54.1%	63.4%	64.0%	64.4%
Percentage of pupils who achieved at least grade 5 in English and Maths GCSE	29.7%	39.4%	41.3%	43.5%

Further information about GCSE grading is available at: https://www.gov.uk/government/publications/gcse-new-grading-scale-factsheets

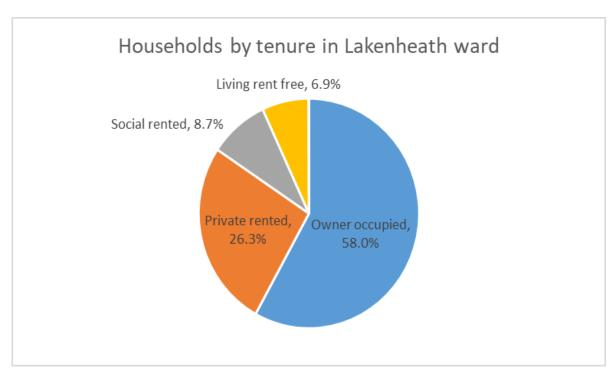
Highest level of qualification held: (Source: Census 2011)

Highest level of qualification held -all	Lakenheath	West	
usual residents aged 16 and over	ward	Suffolk	England
No qualifications	28.8%	23.5%	22.5%
Level 1 qualifications	10.4%	14.2%	13.3%
Level 2 qualifications	10.8%	16.2%	15.2%
Apprenticeship	2.8%	4.0%	3.6%
Level 3 qualifications	8.4%	11.4%	12.4%
Level 4 qualifications and above	14.1%	22.7%	27.4%
Other qualifications	24.7%	8.0%	5.7%

Further information on qualification levels is available here: https://www.gov.uk/what-different-qualification-levels-mean/list-of-qualification-levels

Housing

Tenure: (Source: Census 2011)



Tenure (%)	Lakenheath ward	West Suffolk	England
Owner occupied	58.0%	62.9%	63.3%
Private rented	26.3%	18.3%	16.8%
Social rented	8.7%	15.5%	17.7%
Living rent free	6.9%	2.2%	1.3%
Shared ownership	0.0%	1.0%	0.8%

Average house prices (Source: HM Land Registry / ONS)

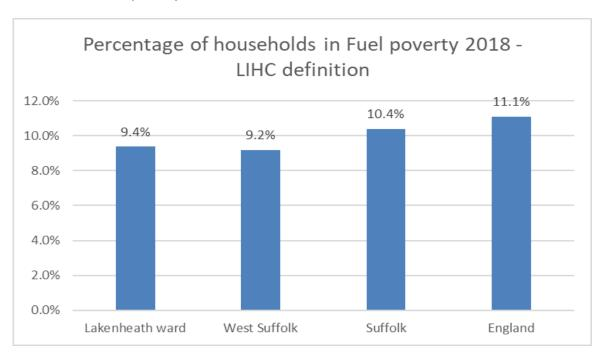
This table shows the median prices paid when homes were sold in the ward; how they compare to other areas; and how they have changed over time.

The data for Wards are shown as a range in median prices paid by the Lower Layer Super Output Areas (LSOAs) that make up the Wards, this is because data are not yet available at West Suffolk ward level.

Note: The figures for 2013 relate to the LSOAs that now make up the West Suffolk wards.

Area	Median house price paid - Sept 2013	Median house price paid - Sept 2018	No. of LSOAs in Ward
Lakenheath ward	£124,000 - £150,250	£189,000 - £195,000	3
Forest Heath	£155,000	£220,000	
St Edmundsbury	£187,500	£277,000	
Suffolk	£168,000	£238,000	
East region	£197,000	£283,000	
England	£185,000	£239,000	

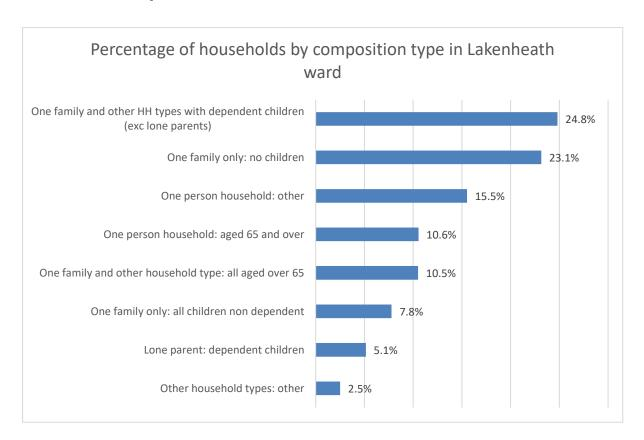
Fuel poverty: (source: Dept. for Business, Energy and Industrial Strategy. 2018 report with 2016 data. Data by LSOA)



Fuel poverty in England is measured using the Government's Low Income High Cost definition (LIHC), which considers a household to be in fuel poverty if: they have required fuel costs that are above average and were they to spend that amount they would be left with residual income below the poverty line.

Families and communities

Household composition: (source: Census 2011)



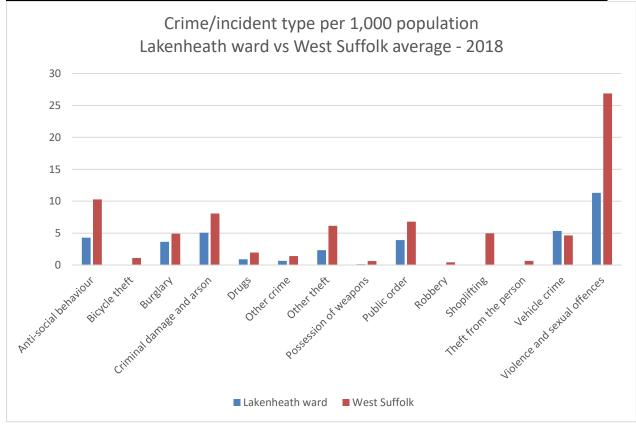
	Lakenheath	West	
% of households	ward	Suffolk	England
Other household types: other	2.5%	4.2%	5.1%
Lone parent: dependent children	5.1%	5.9%	7.1%
One family only: all children non			
dependent	7.8%	8.6%	9.6%
One family and other household			
type: all aged over 65	10.5%	10.3%	8.4%
One person household: aged 65			
and over	10.6%	12.3%	12.4%
One person household: other	15.5%	14.9%	17.9%
One family only: no children	23.1%	21.1%	17.6%
One family and other HH types with			
dependent children (exc. lone			
parents)	24.8%	22.6%	22.0%
Number of households with			
dependent children	704		
% households with dependent			
children	30%	29%	29%

Crime and Anti-social behaviour (ASB): (Source: Police data. Jan – Dec 2018)

Note all data are per 1,000 head of population

The total number of crimes/incidents, including ASB, for Lakenheath ward was 37.59 per 1,000 population.

	Lakenheath			
	ward	West Suffolk	Suffolk	England
Anti-social behaviour	4.29	10.28	11.15	23.04
Bicycle theft	0.00	1.10	1.47	1.62
Burglary	3.64	4.93	5.37	7.21
Criminal damage and arson	5.07	8.08	8.56	9.36
Drugs	0.91	1.95	1.60	2.31
Other crime	0.65	1.39	1.37	1.66
Other theft	2.34	6.15	6.21	9.02
Possession of weapons	0.13	0.62	0.59	0.76
Public order	3.90	6.80	6.64	7.15
Robbery	0.00	0.43	0.61	1.41
Shoplifting	0.00	4.97	5.44	6.13
Theft from the person	0.00	0.66	0.73	1.73
Vehicle crime	5.33	4.65	4.74	7.92
Violence and sexual offences	11.32	26.87	27.56	28.89
All crimes/incidents	37.59	78.89	82.03	108.21



Health and lifestyle

Health:

The table below shows how the residents of Lakenheath ward regard their individual level of health.

	Very good health	Good health	Fair health	Bad health	Very bad health
Lakenheath ward	51.3%	34.8%	10.6%	2.7%	0.6%
West Suffolk	47.6%	35.6%	12.5%	3.4%	0.9%
England	47.2%	34.2%	13.1%	4.2%	1.2%

Lakenheath ward ranks 7 out of the 43 wards of West Suffolk for the percentage of residents stating that they are in 'very good health' (with a ranking of 1 being the highest percentage of residents who state that they are in 'very good health').

Disability:

The table below shows the percentage of residents of Lakenheath ward who consider their day-to-day activities limited because of a health problem or disability which has lasted, or is expected to last, at least 12 months.

	Day-to-day activities limited a lot	Day-to-day activities limited a little	Day-to-day activities not limited
Lakenheath ward	5.2%	8.0%	86.8%
West Suffolk	7.0%	9.0%	84.1%
England	8.3%	9.3%	82.4%

Lakenheath ward ranks 38 out of the 43 wards in West Suffolk for residents who consider they have a limiting long-term illness or disability that limits their daily activities a little or a lot (with a ranking of 1 being the highest percentage of residents who consider they have a limiting long-term illness or disability).