

Ward report: Moreton Hall ward

This report provides a snapshot of Moreton Hall ward, using data that are available at Census Output Area or in some cases Lower Layer Super Output Area (LSOA) level. The number of datasets available at these levels is more limited than at higher levels e.g. district. This means that some datasets are only available in census years at this level and not for more recent years. Please note that due to the methodology used for rounding numbers, values will not always round to 100% when displayed to 1 decimal place.

For further statistical information, please contact the Policy Team on 01284 757634

Name of the first of the first

People

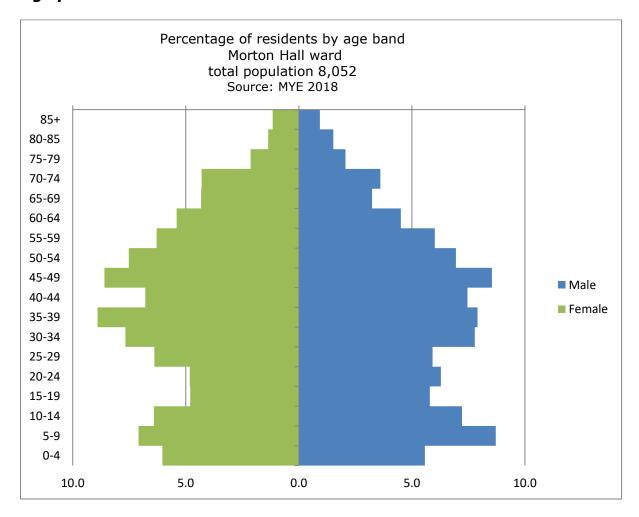
Population:

Moreton Hall ward has a resident population of 8,052 persons. (Source: ONS Mid-Year Estimates (MYE) 2018)

Residential dwellings:

The number of residential dwellings in Moreton Hall ward is 3,329. (Source: West Suffolk Local Land and Property Gazetteer. March 2019)

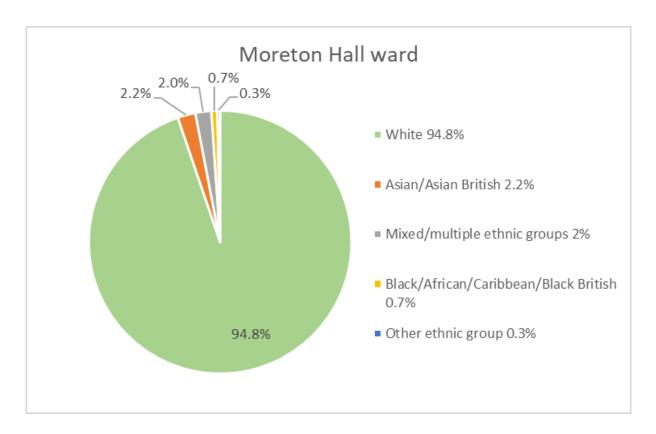
Age profile:



% of resident population	Moreton Hall ward	West Suffolk	England
under 16	21.7%	19.1%	19.2%
16-64	66.0%	59.9%	62.6%
65 and over	12.3%	20.9%	18.2%

Ethnic profile:

The ethnic profile of Moreton Hall ward is shown below. (Source: Census 2011)



	Moreton Hall		
Residents by ethnicity (%)	ward	West Suffolk	England
White	94.8%	94.6%	85.4%
Asian/Asian British	2.2%	1.8%	7.8%
Mixed/multiple ethnic groups	2.0%	1.8%	2.3%
Black/African/Caribbean/Black British	0.7%	1.3%	3.5%
Other ethnic group	0.3%	0.5%	1.0%

Religion:

The table below shows the religion stated by residents. (Source: Census 2011)

Religion %	Moreton Hall ward	West Suffolk	England
Christian	61.6%	62.9%	59.4%
No religion/Religion not stated	36.5%	35.5%	31.9%
Other faiths	1.9%	1.6%	8.7%

Economy and skills

Businesses: (Source: Mint UK)

Moreton Hall ward has a total of 976 businesses registered at Companies House (April 2019). 39 of these companies employ ten or more people. 93 companies have incorporation dates in the last year (April 2018 – April 2019) i.e. are businesses that have recently started up.

Educational attainment: (Source: Suffolk County Council 2017-18)

The percentage of pupils achieving a 'good level of development' in Early Years Foundation Stage and the percentage of pupils achieving at least grade 4 and grade 5 in English and Maths GCSE is shown below:

	Moreton Hall ward	West Suffolk	Suffolk	England
Percentage of pupils who achieved a 'good level of development' in Early Years Foundation Stage	72.1%	71.0%	71.5%	71.5%
Percentage of pupils who achieved at least grade 4 in English and Maths GCSE	79.8%	63.4%	64.0%	64.4%
Percentage of pupils who achieved at least grade 5 in English and Maths GCSE	47.2%	39.4%	41.3%	43.5%

Further information about GCSE grading is available at: https://www.gov.uk/government/publications/gcse-new-grading-scale-factsheets

Highest level of qualification held: (Source: Census 2011)

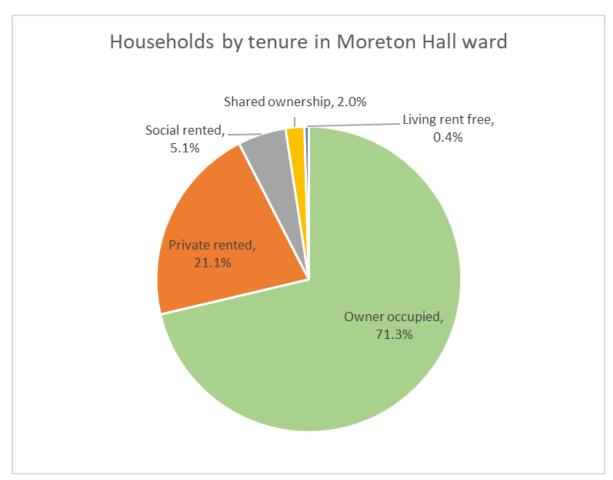
Highest level of qualification held -all usual residents aged 16 and over	Moreton Hall ward	West Suffolk	England
No qualifications	10.5%	23.5%	22.5%
Level 1 qualifications	13.7%	14.2%	13.3%
Level 2 qualifications	18.1%	16.2%	15.2%
Apprenticeship	3.3%	4.0%	3.6%
Level 3 qualifications	14.8%	11.4%	12.4%
Level 4 qualifications and above	34.1%	22.7%	27.4%
Other qualifications	5.5%	8.0%	5.7%

Further information on qualification levels is available here: different-qualification-levels-mean/list-of-qualification-levels

https://www.gov.uk/what-

Housing

Tenure: (Source: Census 2011)



Tenure (%)	Moreton Hall ward	West Suffolk	England
Owner occupied	71.3%	62.9%	63.3%
Private rented	21.1%	18.3%	16.8%
Social rented	5.1%	15.5%	17.7%
Shared ownership	2.0%	1.0%	0.8%
Living rent free	0.4%	2.2%	1.3%

Average house prices (Source: HM Land Registry / ONS)

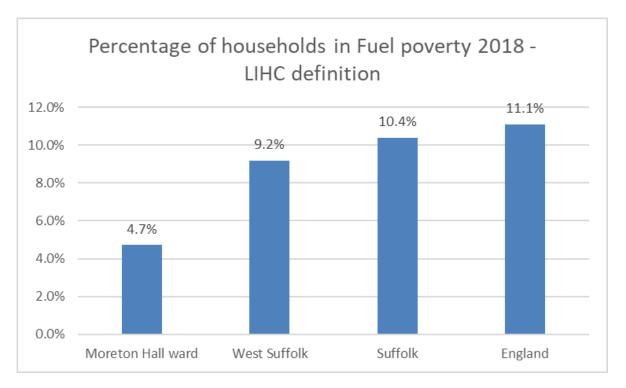
This table shows the median prices paid when homes were sold in the ward; how they compare to other areas; and how they have changed over time.

The data for Wards are shown as a range in median prices paid by the Lower Layer Super Output Areas (LSOAs) that make up the Wards, this is because data are not yet available at West Suffolk ward level.

Note: The figures for 2013 relate to the LSOAs that now make up the West Suffolk wards.

Area	Median house price paid - Sept 2013	Median house price paid - Sept 2018	No. of LSOAs in Ward
Moreton Hall ward	£163,500 - £220,000	£255,000 - £310,000	6
Forest Heath	£155,000	£220,000	
St Edmundsbury	£187,500	£277,000	
Suffolk	£168,000	£238,000	
East region	£197,000	£283,000	
England	£185,000	£239,000	

Fuel poverty: (source: Dept. for Business, Energy and Industrial Strategy. 2018 report with 2016 data. Data by LSOA)

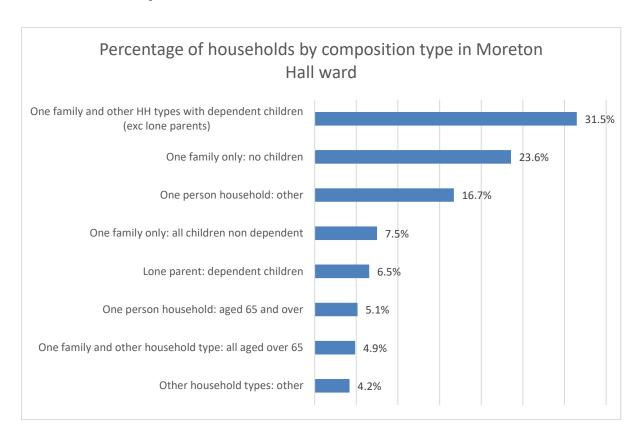


Fuel poverty in England is measured using the Government's Low Income High Cost definition (LIHC), which considers a household to be in fuel poverty if: they have required fuel costs that are above average and were they to spend that amount they would be left with residual income below the poverty line. West Suffolk Council

Produced April 2019, updated Oct 2019 with MYE 2018

Families and communities

Household composition: (source: Census 2011)



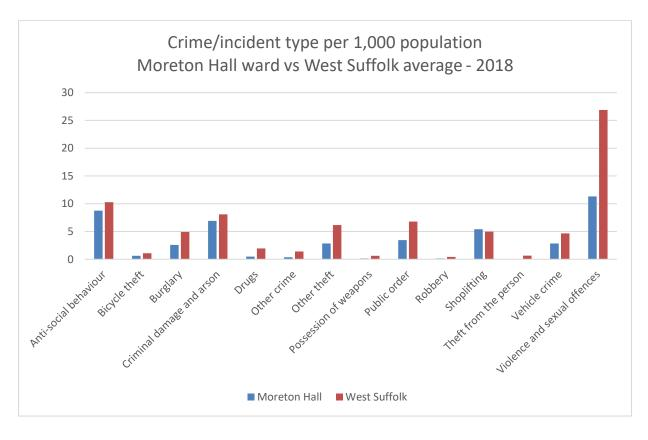
	Moreton Hall		
% of households	ward	West Suffolk	England
Other household types: other	4.2%	4.2%	5.1%
One family and other household			
type: all aged over 65	4.9%	10.3%	8.4%
One person household: aged 65			
and over	5.1%	12.3%	12.4%
Lone parent: dependent children	6.5%	5.9%	7.1%
One family only: all children non			
dependent	7.5%	8.6%	9.6%
One person household: other	16.7%	14.9%	17.9%
One family only: no children	23.6%	21.1%	17.6%
One family and other HH types			
with dependent children (exc. lone			
parents)	31.5%	22.6%	22.0%
Number of households with			
dependent children	1197		
% households with dependent			
children	38%	29%	29%

Crime and Anti-social behaviour (ASB): (Source: Police data. Jan – Dec 2018)

Note all data are per 1,000 head of population

The total number of crimes/incidents, including ASB, for Moreton Hall ward was 45.80 per 1,000 population.

	Moreton Hall	West Suffolk	Suffolk	England
Anti-social behaviour	8.74	10.28	11.15	23.04
Bicycle theft	0.62	1.10	1.47	1.62
Burglary	2.59	4.93	5.37	7.21
Criminal damage and arson	6.89	8.08	8.56	9.36
Drugs	0.49	1.95	1.60	2.31
Other crime	0.37	1.39	1.37	1.66
Other theft	2.83	6.15	6.21	9.02
Possession of weapons	0.12	0.62	0.59	0.76
Public order	3.45	6.80	6.64	7.15
Robbery	0.12	0.43	0.61	1.41
Shoplifting	5.42	4.97	5.44	6.13
Theft from the person	0.00	0.66	0.73	1.73
Vehicle crime	2.83	4.65	4.74	7.92
Violence and sexual offences	11.33	26.87	27.56	28.89
All crimes/incidents	45.80	78.89	82.03	108.21



Health and lifestyle

Health:

The table below shows how the residents of Moreton Hall ward regard their individual level of health.

	Very good health	Good health	Fair health	Bad health	Very bad health
Moreton Hall ward	58.9%	32.6%	6.8%	1.4%	0.3%
West Suffolk	47.6%	35.6%	12.5%	3.4%	0.9%
England	47.2%	34.2%	13.1%	4.2%	1.2%

Moreton Hall ward ranks 3 out of the 43 wards of West Suffolk for the percentage of residents stating that they are in 'very good health' (with a ranking of 1 being the highest percentage of residents who state that they are in 'very good health').

Disability:

The table below shows the percentage of residents of Moreton Hall ward who consider their day-to-day activities limited because of a health problem or disability which has lasted, or is expected to last, at least 12 months.

	Day-to-day	Day-to-day	Day-to-day
	activities limited	activities	activities not
	a lot	limited a little	limited
Moreton Hall ward	2.6%	5.2%	92.2%
West Suffolk	7.0%	9.0%	84.1%
England	8.3%	9.3%	82.4%

Moreton Hall ward ranks 43 out of the 43 wards in West Suffolk for residents who consider they have a limiting long-term illness or disability that limits their daily activities a little or a lot (with a ranking of 1 being the highest percentage of residents who consider they have a limiting long-term illness or disability).